## RESOLUTION

No2019 103 101

To the HONORABLE MICHAEL HERRELL, Chairman, and Members of the Hawkins County Board of Commission in Regular Session, met this 25th day of March, 2019.

**RESOLUTION IN REF:** 

APPROVAL TO ACCEPT A \$20,000 GRANT FROM RURAL ACCESS TO HEALTH AND HEALTHY ACTIVE BUILT ENVIRONMENTS (RAHHABE) THROUGH THE HAWKINS COUNTY HEALTH DEPARTMENT

WHEREAS, the Rural Access to Health and Healthy Active Built Environments (RAHHABE) grants are being distributed from the Tennessee Department of Health to the local Health Departments. The said grant is in the amount of \$20,000 and is to be used for promoting physical activities for the citizens in their county; and

WHEREAS, the grant does not require a local match.

NOW THEREFORE BE IT RESOLVED that approval be given for Hawkins County to accept this grant for the Health Department.

Introduced By Esq. John Metz, Bdgt Comm Chrmn	ACTION:	AYE	NAY	PASSED
Seconded By Esq	Roll Call			
Date Submitted 3-11-19	_ Voice Vote _			
County Clerk	_ Absent _ COMMITTEE ACTION			
Ву:				
Chairman				
Mayor	Mayor's Action: Approved		Veto	

## RESOLUTION

No. <u>2019 1 03 102</u>

To the HONORABLE Michael Herrell, Chairman, and Members of the Hawkins County Board of Commission in Regular Session, met this 25th day of March 2019.

**RESOLUTION IN REFERENCE:** 

IMPLEMENTATION OF A MINIMUM 60-DAY WAITING PERIOD BEFORE A COUNTY EMPLOYEE IS ELIGIBLE FOR HEALTH INSURANCE COVERAGE

WHEREAS, a significant turnover rate in county-paid positions within the first 60 days of employment is being observed, and

WHEREAS, currently the county's health insurance program takes effect the first day of the month following the employment date and frequently the employee uses the health insurance benefits immediately and prior to it becoming effective, and

WHEREAS, the employee-paid share of the cost is not deducted until the first pay period the insurance becomes effective, and

WHEREAS, if the employee has received their insurance card and used the insurance and resigns prior to paying his or her portion of the cost of insurance, the county is liable for payment of the employee's portion as well as the county's portion and incurs other miscommunications and paperwork, and

WHEREAS, section 2708 of the Public Health Service Act, as added by the Patient Protection and Affordable Care Act allows for a maximum 90-day Waiting Period for Health Care Coverage, now

THEREFORE, BE IT RESOLVED, that if an employee is hired on the first day of the month, insurance would become effective on the first day of the month following 60 days of employment. For example, if the hire date is May 1, the effective date for insurance would be July 1. If an employee is hired on any day after the first day of the month, the effective day would be the first day of the month following 60 days employment. Essentially, if an employee hire date is other than the first day of the month, the waiting period would be more than 60 days but less than 90 days. For example, if the hire date is May 15, the effective date for insurance would be August 1. In this example, 60 days after hire date would occur in the middle of July, but coverage must begin on the first day of the month.

BE IT FURTHER RESOLVED, that employees hired prior to the adoption of this resolution will fall under the old effective date the first of the month following date of hire.

Introduced by Esq. Mark DeWitte		ACTION:	AYE	NAY	PASSED
Seconded by Esq		Roll Call			
Date Submitted 3-11-19		Voice Voice			
Maren & Cause		Absent			
County Clerk	Committee Action				
Ву:	<del>.</del>				
Chairman					
Mayor	Mayor's Action: App	roved		Veto	

## RESOLUTION

No. 2019 1 03 103

To the HONORABLE MICHAEL HERRELL, Chairman, and Members of the Hawkins County Board of Commission in Regular Session, met this 25th day of March, 2019.

**RESOLUTION IN REF:** 

APPROVAL OF COUNTY ROAD NAME LIST FOR HAWKINS COUNTY, TENNESSEE AS OF DECEMBER 31, 2018

WHEREAS, Tennessee Code Annotated requires that the county road superintendent prepare a list of county roads each calendar year. This list is to be approved by the Legislative Body; and

WHEREAS, the attached list classifies roads by name, location, type, width, length and right of way with a list of newly accepted roads and changes listed in front. This list is the roads that Hawkins County identified as county roads as of December 31, 2018.

THEREFORE BE IT RESOLVED THAT the Legislative Body approve the road list as the official list of roads in Hawkins County.

Introduced By Esq. Dawson Fields, Chrmn Rd Comm	ACTION: AYE NA	Y PASSED
Seconded By Esq	Roll Call	
Date Submitted 3-/1-19	Voice Vote	
County Clerk	AbsentCOMMITTEE ACTION	
Ву:		
Chairman	<u> </u>	
Mayor	_ Mayor's Action: Approved	Veto

# Hawkins County Highway Department 2018 County Road List

Additions made to the county roads for 2018:

Brigade Road

Edgar Trent Road

Wallace Road

# Hawkins County Road Report

Road List by Road Name

Road	Beginning	/Ending		Length (MI)	ROW	Surf Width	Surf Type	Roadbed	Class	
A									•	
Adams Lane		Highway 31		3.40	30	14	PVD	18		
AFG Road	Off 11 W	To Dead End,	Church Hill Comment	2.60	0	24	ASP	28	1	
			Comment	Resum	aced.or	0-10-198	92, @ \$	55, <b>4</b> ∠5.∠ I	(Maintained)	
Albert Anderson Road	Stanley Valley Road	Dead End, S	urgoinsville	0.25	0	12	PVD	16	3	
Alden Court	Off Carter Valley Road	To Dead End,	Church Hill Comment	0.10 Januar	0 y 1993	18	ASP	22	2	
Alexander Crossing Road	Off Carter Valley Road	To Dead End,	Church Hill Comment	0.50 Curbs	50	26	ASP	30	1	
Allen Lane	Stanley Valley Rd.	Va. State Line	Surgoinsville Comment	0.80 Deede	30 d : Dec	18 . 05,196	PVD 9	20	1	
Allen Lane Road	Hickory Cove Road	To Dead End,	Rogersville	0.40	30	14	PVD	18	3	
Allenwood Drive	Willow Creek Drive	Dead End 75 ft de Sac	Turn Around Cul	0.60	50	20	ASP	24	1	
			Comment	1.) Ac	cepted	by Coun	ity-June	23, 2008		
Amis Chapel Road	Off Carter Valley Road	To Carter Valley	y, Surgoinsville	1.85	50	15	PVD	19	3	
			Comment	Deed:1	10-21-1	1967, Sh	ortened	0.1 1/2 te	enths Co.Ct.	
Amis Road	Off Hwy 347	To Dead End,	Rogersville	0.20	0	12	PVD	16	3	
Anderson Road	Off Amis Chapel Road	To Dead End,	Surgoinsville	0.70	0	16	PVD	20	2	
Andy Horton Circle	Frost Road	Frost Road	Surgoinsville	0.20	0	14	PVD	14	0	
			Comment	Was W	/hite Oa	ak Rd.20	006			
Armstrong Circle	OLD UNION ROAD	To Old Union R	d, Church Hill	0.10	0	13	PVD	17	3	
Arnold Road	Off Goshen Valley	To Dead End,	Church Hill Comment	0.20 Deed: /	0 Aug.26	25 ,1976	ASP	28	1	
Arnott Road	Walker Church Road	Dead End,	St. Clair	0.30	0	12	PVD	16	3	

Road	Beç	ginning/Ending	Length (MI)	ROW	Surf Width	Surf Type	Roadbed	Class
Arrington Lane	Off Arrington Road	To Dead End, Rogersville	0.70	0	14	ASP	18	3
Arrington Road	Off Marble Hall Road	To Dead End, Rogersville	0.50	0	22	ASP	26	1
Arrowhead Drive	Off Hwy 11 W North	To Dead End, Rogersville	0.60	0	12	PVD	16	3
Arthur Road	Off Sulphur Springs	To Dead End	0.20	0	12	ASP	16	3
Ashwood Court	Hickory Hills Road	Dead End Church Hill	0.10	0	16	PVD	20	2
Austin Circle	McKinney Chapel Road	Dead End	0.50	50	25	ASP	29	1
Austin Drive	McKinney Chapel Road	Dead End Rogersville  Comment	0.60 2007- <i>4</i>	Asphalte	25 ed- <b>\$42</b> 2	ASP 80.00	29	1
Austin Mill Road	McKinney Chapel Road	Guntown Road Rogersville Comment	2.10 <b>2007-</b> 4	0 12280.0	16 10	PVD	20	2
Autumn Lane	Carpenter Circle	Dead End, Rogersville	0.10	0	14	PVD	18	3

Road	В	eginning/Ending	Length (MI)	ROW	Surf Width	Surf Type	Roadbed	Class
<b>B</b>								
acon Road	Off 113 State Route	Dead End, Rogersville	0.20	30	20	PVD	24	1
		Comme	nt Deed:	Nov.06	,1965			
ailey Johnson Road	Old 11 W	Dead End, Lakeview	0.20	0	14	PVD	18	3
all Hill Road	Tunnell Hill Road	Dead End, Surgoinsville	0.10	50	12	PVD	16	3
		Comme	nt Deed:	Oct. 06	5,1987			
all Road	Off Richards Road	To Dead End, Rogersville	1.40	30	14	PVD	18	3
		Comme	nt Deed:	Dec. 0	5,1969			
aracah Valley Road	War Creek Road	Dead End, Clinch	0.30	50	14	PVD	18	3
		Comme	nt Deede	ed in 19	96			
Baranco Road	Poor Valley Road	Dead End Mt. Carmel City	0.20	0	10	GRV	14	4
		Comme	nt Taker	by City	of Mour	nt Carme	el.	
Barker Road	Off Poor Valley Road	DEAD END, Rogersville	0.25	0	12	PVD	16	3
Sarnett Hollow Road	Berry Road	Ridge Road, Rogersville	1.60	0	16	PVD	20	2
		Comme	nt Deed	: June 2	23, 1992.	25 MP	H C.CT.	3-26-07
Barrett Hollow Road	Grassey Creek Road	Mt. View Road Church Hill	2.50	0	15	PVD	14	3
Barrett Lane Road	Old Union Ave	Carter Valley, Church Hi	1.40	50	18	PVD	22	2
		Comme	nt Deed-	- Sep	tember 3	0, 1993	1	
Barton Road	Off Stoney Point	Dead End, Surgoinsville	0.80	30	12	PVD	16	3
		Comme	nt Deed-	Janua	ary 18, 1	960		
Barton Road	Carter Valley	Dead End, Surgoinsville	0.80	30	14	PVD	18	3
		Comme	nt Deed-	Mar	ch 26, 1	986		
Bass Lane	Long Hollow Road	Dead End, Surgoinsville	0.50	0	20	PVD	24	1
		Comme	nt Deed-	July 2	7, 2000			
Bays Mountain Road	Off Mt. View Road	Dead End, Beech Creek	1.30	0	16	PVD	16	2

Road	Be	ginning/Ending	Length (MI)	ROW	Surf Width	Surf Type	Roadbed	Class
Bean Road	Off Old 11 W	Dead End, Lakeview	0.30	50	14	PVD	18	3
		Comme	nt Deed	,	June 29,	1967		
Bear Hollow Road	Old Stage Road	Main Street, Rogersville	2.00	50	18	ASP	22	2
		Comme	nt Deed-	Feb	ruary, 25	, 1967		
Beauty Salon Road	Off Hwy 31	Dead End, Mooresburg	0.20	0	14	PVD	18	3
Beaver Lane	11 W North	Brooks Point Dr. Rogersvill	1.10	0	18	ASP	18	2
		Comme	nt Resur	faced A	Aug.1996	@ \$44	,732.46	
Beaver Road	Smith Hollow Lane	Dead End Church Hill	0.20	50	10	PVD	14	3
Beech Drive	Glenn Spoons Road	Dead End, Lakeview	0.10	0	11	PVD	15	4
Beech Grove Road	Hwy 66	Speedwell Road, Bulls Ga	2.20	50	18	PVD	22	2
	.,	Comme			anuary 2			_
Beechnut Hill Road	Hickory Hills	Valley Drive Church Hill	0.20	0	25	ASP	29	1
Beechwood Hills	Williams Road	Dead End, Surgoinsville	0.30	0	16	ASP	20	2
Ben Hill Road	Off 347	Dead End (last road), Beech Creek	0.80	0	14	PVD	14	3
Bentley Road	Grassy Valley Road	Dead End, St. Clair	0.11	30	12	PVD	16	3
		Comme	nt Deede	d : De	c. 11th,1	961		
Berry Drive	Slate Hill	Dead End, Mooresburg	0.50	50	16	ASP	18	2
		Comme	t Deed	- Octo	ber 16, 1	1987 20	06-Aspha	ilted \$37373.00.
Berry Lane	Robertson Creek Road	Clemons Road, St Clair	0.70	0	13	PVD	17	3
Berry Road	Hwy 66 South	Longtown Road, BULLS GA	P 2.40	30	16	PVD	20	·· · · · · · · · · · · · · · · · · · ·
•	•	Comme			il 25, 197			_
Bert Price Road	Choptack Road	Dead End, Lakeview	1.00	0	14	PVD	18	3
Betner Morelock Road	Off State Route 347	Dead End, Beech Cree	0.30	0	12	PVD	12	3
Bible Drive	Morgan Drive	to Apartments, Rogersy	lle 0.50	0	16	PVD	20	2
	-							
Bible Lane	Morgan Est	Dead End, Rogersville	0.10	0	12	PVD	16	3

Road	Beginning	Ending		Length (MI)	ROW	Surf Width	Surf Type	Roadbed	Class
Big Branch Road	McMillian Road	Dead End,	Beech Creek	0.70	0	12	PVD	12	3
Big Creek Meadows Road	Big Creek Meadows Subd off Stanley	Stanley Valley	Road	0.22	50		PVD	22	1
			Comment	Accept	ted by C	County	Court 02-	25-08. R	OW 11-06-2007
Big Elm Road	Carter Valley Road	Kingsport City Carmel	Limit, Mt.	2.70	0	16	ASP	20	1
			Comment	Resurf	aced N	ovembe	er 2004 -	\$96,115.	68
Big Hill Road	Off 11 W	Grainger Coun Mooresburg	ty Line,	4.04	50	16	ASP	20	2
		_	Comment	Deed-	Augus	t 15, 19	963		
Big Oak Road	Carter Valley	to Railroad Und Church Hill	derpass,	0.30	40	15	PVD	19	3
Big Oak Road	Railroad Underpass	Dead End,	Church Hill	0.40	0	10	ASP	14	3
Big Oak Road	Railroad	Stanley Valley,	Church Hill	0.50	0	13	PVD	17	3
Big Oak Road	Carter Valley Road	to Railroad ( no Carmel	ot Co.) Mt.	0.90	0	22	PVD	26	1
			Comment	This se	ection b	elongs	to City of	Mt. Carr	nent.
Big Springs Road	McKinney Chapel Road	Hwy 66,	Rogersville	1.25	0	20	ASP	24	1
Bill Hicks Road	Hwy 70 North	Dead End,	Rogersville	0.30	0	12	PVD	16	3
			Comment	Deed;	Dece	mber 5	, 1969		
Bingham Road	Lee Valley Road	Dead End,	St. Clair	1.30	50	18	PVD	22	2
			Comment	Deed	Septe	ember	25, 1992		
Birdie Drive	Golf View Road	Guntown Road Rogersville	l,	0.40	0	18	ASP	22	2
Black Sheep Hollow Road	Shiloh Church	Sweet Creek R	Road, Clinch	2.80	0	12	PVD	16	3
Blevins Road	Hwy 11 W	Stanley Valley Surgoinsville	Road,	0.80	0	18	ASP	22	2
Bloomer Road	Old 11 W Hwy	Dead End,	Surgoinsville	0.20	0	21	PVD	25	1
Bowlin Lane	West Caney Creek Road	Dead End,	Rogersville	0.40	30	12	PVD	16	3
			Comment	Deed	Decen	nber,	13, 1965		

Road	Beginni	ing/Ending		Length (MI)	ROW	Surf Width	Surf Type	Roadbed	Class	
Bowlin Road	Youngstock Road	Dead End,	Clinch	0.10	0	12	PVD	16	3	
radley Creek Road	11 W	Carters Valley I Hill	Road, Church	2.10	50	28	ASP	32	1	
			Comment	Approv	al Oct	ober 27	, 2003 1	by County	Court.	
Bradshaw Chapel Road	Okalona Road	Dead End,	Church Hill	0.10	0	14	PVD	18	3	
Bradshaw Road	Old Hwy 113	HWY 113 Persia		0.20	0	20	ASP	24	1	
Bray Road	Stanley Valley Road	Hickory Cove,	Rogersville	1.90	50	16	PVD	20	2	
			Comment	Deed	Aug	ust 18, 1	1969			
Brent Owens Road	Rough Hollow Road	Dead End,	Lakeview	0.20	0	13	PVD	17	3	
Brewer Road	Choptack Road	Dead End,	Lakeview	0.40	0	14	PVD	18	3	
Bridgeport Bay	Off 11 W	Dead End,	Lakeview	0.40	0	24	ASP	28	1	
Bridgeport Circle	Off 11 W	11 W,	Lakeview	0.50	0	24	ASP	28	1	
Brigade Road	Ridge Haven Rd	Dead End Church Hill		0.20	0	16	PVD	20	2	
Bright Road	Shipley Road	Dead End,	Church Hill	0.20	30	14	PVD	18	3	
		·	Comment	Deede	d: Marc	ch 31st,1	1964			
Bright Road	Stanley Valley Road	Dead End,	Church Hill Comment	0.45 Deed-	30 March	14 1 31, 196	PVD 3 <b>4</b> ,	18	3	
Brooks Circle	Sky View Road	Dead End,	Rogersville	0.10	0	20	ASP	24	1	
Brooks Landing Circle	11 W North	11 W	Rogersville	0.70	50	24	PVD	28	1	
			Comment	RESU	RFACE	D MAY	2009 \$6	8,201.65		
rooks Pointe Drive	Beaver Lane Road	Dead End,	Rogersvo;;e	0.40	50	22	ASP	24	1	
Brooks Road	Old Persia Road	Dead End,	Persia	0.20	0	14	ASP	18	3	
Brooks Road	Hwy 31	Dead End,	Mooresburg	0.30	40	14	ASP	18	3	
			Comment	Resurf: \$62,39		ug.1991	-\$ 20,83	36.71 Re-	surfaced	l Aug 2009-

Road		ginning/Ending		Length (MI)	ROW	Surf Width	Surf Type	Roadbed	Class	
Brown Drive	Morgan Drive	to Apartments ,Rogersville		0.30	0	12	ASP	16	3	
Brown Road	Clinch Valley Road	Dead End, Clin	ch	0.20	30	11	PVD	15	4	
		Co.	mment	Deede	d: Jan.	09,1965				
Brown Road	Off 347	Dead End, Beech C	Creek	0.40	30	14	PVD	18	3	
		Co.	mment	Deed-	Janu	ary 9, 19	165,			
Brownlow Street	Off 11 W,By Pass	Dead End		0.40	0	8	PVD	12	4	
Browns Mountain Road	Off 347	County Line Road, E	Beech	3.20	50	16	PVD	18	2	
		Co	mment	Deed	Septe	mber, 7	, 1979			
Browns Mountain School Road	Brown Mountain Road	Greene County Line, B Creek	eech	0.70	0	14	PVD	18	3	
Bulls Gap- St. Clair Road	Hwy 113	Hwy 11 E, Bulls Ga	ap	5.50	50	21	ASP	25	1	
		Co	mment	RESU	RFACE	D: APRI	L, 2002	- \$147,81	0.88	
Bunker Hill Road	Bear Hollow Road	Dead End, Rogers	sville	0.40	0	12	PVD	16	3	
Burchfield Road	War Valley Road	Dead End, Surgoinsville		0.55	30	11	PVD	15	4	
		•	mment	Deede	d: July	31, 1970	),			
Burlington Road	AFG Glass Plant Road	11 W, Surgoin:	sville	0.40	0	24	PVD	28	1	
Burlington Road	Frisco Street	Big Oak Road, Mt. (	Carmel	0.45	0	25	ASP	29	1	
-		Co	mment	20 MPI	∃ Spee	d Limiit	11/26,20	007 C.Ct.		
Bussell Lane	Off Tunnell Hill Road	Dead End, Rog	ersville	0.30	50	14	PVD	18	3	
		Co	mment	Deed-	Febr	uary 13,1	1998.			
Butcher Valley Road	Hwy 70	Hwy 347, Rogers	ville	5.60	50	20	PVD	24	1	
		Co	mment	Deed	Dec	ember 5	, 1969,			
Buttry Road	Old Mill Road	Dead End, Rogers	ville	0.40	30	14	PVD	18	3	
		Co	mment	Deede	d: Marc	h 21st,1	964			
Buzzard Roost Road	Pleasant Hill Road	Gulley Road, Bulls	Gap	1.80	50	16	PVD	20	2	
		Co.	mment	Deede	d: June	26th,19	85			

Road	В	eginning/Ending		Length (MI)	ROW	Surf Width	Surf Type	Roadbed	Class	
Byington Road	Shanks Gap	Watterson Ga Surgoinsville		2.00	30	17	ASP	21	2	
			Comment	Deed	June	e 13, 196	88,			
Byrd Creek Road	Shiloh Church Road	Hwy 66,	Clinch Comment	2.80 Deed	30 Dece	10 mber 9,	PVD 1993,	14	4	

Road		eginning/Ending		Length (MI)	ROW	Surf Width	Surf Type	Roadbed	Class
<b>C</b>				-					
Caldwell Road	War Valley Road	Longs Bend Road	d	1.30	0	10	ASP	14	4
Calef Drive	Slate Hill Road	Back to Same	Mooresburg	0.10	0	12	PVD	16	3
California Ave	Church Rd.	Dead End,	Church Hill Comment	0.80 20 MP	30 H <b>N</b> ov.2	16 26th,200	ASP	20	2
California Road	Church Road	California Ave. Area	Church Hill	0.40	0	16	ASP	20	2
			Comment	20 MP	H spee	d limit N	ov. 26th	,2007	
Calvary Church Road	Isenburg Lane	Dead End,	Mooresburg	0.30	0	20	ASP	24	1
Cam Kirk Road	Thorps Chapel Road	Doolittle Road,	St. Clair	1.60	0	14	PVD	18	3
Campbell Dr.	Carters Valley Road	Dead End, Mt. C	armel	0.20		30	ASP	34	1
Campbell Drive	Caney Creek Road	Campbell Hgts.,	Rogersville	0.75	0	22	ASP	26	1
Caney Creek Road	Hwy 66 North	Hwy 70 North,	Rogersville	3.20	50	20	ASP	24	1
			Comment	Deede	d: 6/23	/1986-R	esurface	ed in 2000	)-\$129,794
Caney Valley Loop	Virginia Line	Stanley Valley, Surgoinsville		7.10	0	18	ASP	22	2
			Comment	Resurf	aced 10	0-03-200	05 - \$9	1,526.34	
Caney Valley Road	Hickory Cove Road	Caney Valley Loc Surgoinsville	op,	4.50	50	21	ASP	25	1
		·	Comment	Deed -	Dec- 5	- 1969 7	'-03-200	5- 10162	8.00
Cannon Ave.	Burlington Road	Dead End,	Church Hill	0.10	0	22	ASP	26	1
			Comment	20 MPI	H Spee	d Limit 1	1/26/20	007 C.ct.	
Cannon Road	Lake Cove Road	Dead End,	Mooresburg	0.50	0	16	PVD	20	2
Cantrell Road	Longstown Road	Walker Church R	d. St. Clair Comment	1.00 Deed 1	50   <b>2-7-</b> 19	16 <b>84</b>	PVD	20	2
Carolina Street	Frisco Ave.	Dead End,	Church Hill Comment	0.90 20 MPI	0 H 11/26	25 3/2007 C	ASP	29	1

Road		Beginning/Ending		Length (MI)	ROW	Surf Width	Surf Type	Roadbed	Class	
Carolina Street	Kinkead Estates	Dead End,	Church Hill	1.20	0	22	PVD	26	1	
			Comment	20 MP	∃ Spee	d Limit -	11/26/2	007 C.CT		
Carpenter Circle	11 W	Hoods Metal,	Rogersville	0.30	30	22	ASP	26	1	
			Comment	Deeded	d: Marc	h 14,19	88			
Carpenter Road	Hwy 31	Midway Church Mooresburg	Rd,	1.70	30	18	PVD	22	2	
			Comment	Deed	- 7-09-	-1970,				
Carroll Circle	Skyview Drive	Dead End,	Rogersville	0.10	0	20	ASP	24	1	
Carter Road	Caney Valley Loop	Dead End, Surgoinsville		0.40	50	9	PVD	13	4	
Carter Valley Loop	Hwy 11 W	Hwy 11 W,	Rogersville	1.50	50	22	ASP	26	1	
Carters Valley Road	Carter Valley Loop	Sr 347	Rogersville	13.30	50	18	PVD	22	2	
			Comment	Deede	d: Feb.	03,196	5			
Carver Road	Hwy 66 North	Dead End,	Choptack	0.70	30	14	PVD	18	3	
			Comment	Deede	d : Aug	. 17,197	3			
Casey Lane	Berry Drive	Dead End		0.20	50	20	ASP	24	1	
Catawba Street	Chestnutt Street	Chestnut St.,	Church Hill	0.40	0	18	ASP	22	2	
Cave Ridge Road	Petersburg Road	Dead End,	Rogersville	0.30	0	14	ASP	18	3	
Cave Ridge Road	Pinhook Road	Dead End,	Rogersville	0.60	0	14	ASP	18	3	
Cave Springs Road	Hickory Cove Road	Hwy 70,	Rogersville	6.30	50	18	ASP	22	2	
			Comment	Deed -	Dec	cember 8	5, 1969	2004-229	970.00	
Cedar Chapel Church Road	Mt. View School Road	Mt View Road,	Church Hill	1.20	0	14	PVĎ	16	3	
Cedar Crest Circle	11 W North	11 W,	Rogersville	0.80	0	21	ASP	25	1	
Cedar Grove Road	Hickory Cove	Dead End,	Rogersville	0.15	0	14	PVĐ	18	3	
Cedar Hill Sub.	Hwy 66 South	Old Hwy 113,	Persia	0.40		18	ASP	22	2	
Cedar Hills Lane	Hwy 66	Old Hwy 113,	Persia	0.40	0	14	ASP	18	1	

Road		Beginning/Ending		Length (MI)	ROW	Surf Width	Surf Type	Roadbed	Class
edar Knoll Road	Harlan Road	Dead End,	Rogersville	0.30	30	23	ASP	27	1
			Comment	Deed	Janua	ry 28, 1	999		
edar Valley Road	Hwy 66 North	Dead End,	Rogersville	1.80	50	16	PVD	20	2
			Comment	Deede	d : Dec	. 27th,1	982		
emetery Road	Church , McPheeters	Cemetery,	Church Hill	0.10	0	12	PVD	12	3
enter Pumpkin Valley Road	Sweet Creek Road	Shiloh Church	Road, Clinch	2.10	30	14	PVD	18	3
			Comment	Deede	d : Oct.	05,196	4		
enter Street	Hwy 70	Hwy 70,	Persia	0.20	0	18	ASP	22	2
handler Lane	McArthur Lane	Dead End,	Mt. Carmel	0.20	0	24	ASP	28	1
haney Road	Brown Mountain Road	Dead End,	Beech Creek	0.40	30	12	PVD	12	3
			Comment	Deed	May	15, 1	963		
happell Road	Smyrna Road	Dead End,	Surgoinsville	0.20	50	16	ASP	20	2
herokee Drive	Hagood Subdivision	Dead End,	Rogersville	0.20	50	12	PVD	16	3
			Comment	Deed	Septe	mber 24	4, 1990		
herokee Lane	Arrington Lane	Dead End,	Rogersville	0.20	0	20	ASP	24	1
herry Lane	Haun Road	Dead End,	Church Hill	0.25	0	12	PVD	12	3
hesnutt Town Road	Flora Ferry Road	Dead End,	Rogersville	0.70	50	12	PVD	16	3
HESHULL FOWH INDIA	riora i ciry itoad	Dead Elia,	Comment			02,198		,0	J
hestnut Street	Cawtawba	Dead End,	Church Hill	0.60	0	20	ASP	24	1
heyanna Court	English Road	Deadend		0.05	50	22	ASP	24	
noyama oour	2.191077 1 1000	Doddona	Comment					tober 27,	
hantask Boad	Old 11 W Road	Hun, GG	Lakeview			-			
hoptack Road	Old 11 AA LONG	Hwy 66,	Comment				ASP -1994 - 3 7,518.68		1 31 Resurfaced
Christians Bend Road	Goshen Valley Road	Dead End,	Church Hill	6.10	50	20	ASP	24	1
	-		Comment	Deed 262,00		ember 1	7, 1986	Resurfac	ed-October 2005

Road	Beginni	ing/Ending	·	Length (MI)	ROW	Surf Width	Surf Type	Roadbed	Class
Christians Lane	Dykes Road	Dead End ,	Church Hill Comment	0.50 Deed:	50 May	12 22, 200	PVD	16	3
Christina Drive	Zion Hill Road	Private Drive,	Surgoinsville	0.30	0	24	ASP	28	1
Chuck Road	Kite Road	Dead End,	Persia	0.15	0	14	PVD	18	3
Church Lane	Old 11 W	Hwy 31,	Mooresburg	0.40	0	16	ASP	20	2
Church Road	Longs Bend Road	Dead End,	Church Hill	0.10	0	12	ASP	16	3
Church Road	Goshen Valley Road	Christian Bend,	Church Hill	1.00	0	18	PVD	20	2
Cindy Court	English Road	Deadend	Comment		50 er 27, 2 y Road.		ASP inty Cor	24 mmission	1 Approved as
Circle Street	Hwy 70 South	Dead End,	Persia Comment	0.20 Deede	30 ed : Aug	18 1.30,1971	ASP	22	2
Clark Road	Big Hill Road	County Line, Mo	poresburg	0.20		16	PVD	20	2
Clarkdale Sub.	Hwy 11 W	Dead End,	Rogersville	0.40	0	24	ASP	28	1
Clay Davis Road	Hwy 70 North	Dead End,	Rogersville	0.30	0	12	PVD	16	3
Clayton Road	Old Mill Road	Dead End,	Rogersville	0.30	0	14	PVD	18	3
Clemons Lane	Clemons Road	County Line,	St. Clair Comment	0.90 Deed -	0 Septe	14 ember 6,	ASP 1983,	18	3
Clemons Road	Bulls Gap - St. Clair Road	County Line Ro	St Clair Comment	2.00 Resurt	0 faced -	20 06-05-1	ASP 996	24 \$ 70,548.	1 30,
Clicktown Road	Big Elm Road	Dead End,	Mt. Carmel Comment	0.50 Deed	50 Oc	16 tober 13	ASP 3, 1977,	20	2
Clifford Price Road	11 W South	11 W South,	Mooresburg	0.40	0	16	PVD	20	2
Clinch Valley Road	Highway 66	Hancock Count	y Line	2.90	0	12	ASP	16	3
		Cinion .	Comment	5-26-2	011-res	surfaced	\$202	2,432.69	

Road	_	ning/Ending	<u>-</u>	Length (MI)	ROW	Surf Width	Surf Type	Roadbed	Class	
Clinch Valley Road	Hwy 66	Hwy 70,	Clinch	6.07	50	22	PVD	26	1	
Clonce Road	Sycamore Lane	Hwy 70,	Rogersville	0.60	0	12	PVD	16	3	
Cloud Circle Road	Off Moreland Road	Dead End,	Mooresburg	0.10	0	12	PVD	16	3	
Clouds Creek Road	Choptack Road	Dead End,	Lakeview Comment	3.90 Deed	30 De	16 ecember	PVD 5, 1969	20	2	
Clover Circle	Big Circle Road	Moreland Road,	Mooresburg	0.50		16	PVD	20	2	
CLYDE ROAD	CARTERS VALLEY LOOP	Deadend	Comment	0.02 Record	30 ded Dea	16 ed Book	GRV 134-364	16 <b>!</b>	2	
Coates Road	Ridge Road	Dead End,	St. Clair Comment	0.60 Deede	30 d : May	14 21,196	PVD 2	18	3	
Cobb Road	Gravely Valley Road	Dead End,	Surgoinsville Comment	1.30 Deede	50 d : July	18 07,197	PVD 7	22	2	
Coffey Circle	Morrisett Chapel Road	Culd-a-sac,	St. Clair Comment	0.20 Deed	50 April (	12 09,1998	PVD	16	3	
Cold Comfort Road	Mt. Carmel City Limits	Lloyd Chapel,	Mt. Carmel Comment	0.85 Deede	50 d : Dec	18 . 05,196	ASP 9	22	2	
Cold Springs Road	Carters Valley Road	Looney Gap,	Surgoinsville	2.10	0	17	PVD	21	2	
Coleman Lane	Buzzard Roost Road	Dead End,	Bulls Gap	0.30	0	11	PVD	15	4	• •
Collins Road	Slate Hill Road	County Line Rd Mooresburg	.,	0.20	30	12	PVD	16	3	
		,,,,,,,,,,,,,,,,,,,,,,,,,,,,,,,,,,,,,,	Comment	Deede	d: April	06,1976	3			
Collins Road	Oakolona Road	Dead End,	Church Hill Comment	0.30 Deede	30 d: Marc	14 th 05,19	PVD 70	18	3	
Collins Road	Caney Valley	Dead End, C	Church Hill Comment	0.60 Deed	30 July	14 5, 1969	PVD	18	3	
Colonial Drive	Carters Valley Road	Christina Dr.,	Surgoinsville	0.20	0	24	ASP	28	1	

Road	Be	eginning/Ending	Length (MI)	ROW	Surf Width	Surf Type	Roadbed	Class	
Colonial Hill Drive	Guntown Road	PETERSBURG, Rogersville	0.10	0	18	ASP	22	2	
Colonial Village Road	Guntown Road	Dead End, Rogersville	0.10	0	20	ASP	24	1	
Conant Road	Elm Springs Road	Dead End, Church Hill	0.60	0	14	PVD	18	3	
Cook Road	Carpenter Road	Dead End. Mooresburg Commen	0.20 Deed		12 ch 8, 19	PVD 83,	16	3	
Cooper Road	Carters Valley	Gravely Valley, Surgoinsville	0.75	50	14	PVD	18	3	•
		Commen	Deed	ed 8- 24	-1970 L	engther	ned by 1 1	/2 tenths ,'	06.
Cooper Street	Ellis Lane	Dead End, Mt. Carmel	0.20	0	22	PVD	26	1	
Cooper Street	Carter Valley Road	Dead End, Church Hill	0.25	0	18	ASP	22	2	
Cope Lane	Hickory Cove Road	Dead End, Rogersville	0.60	0	10	PVD	14	4	
Cope Road	Clinch Valley Road	Dead End, Clinch Commen	0.10 Deed		12 j. 24th,1	PVD 970	16	3	
Cope Road	North Shephard	Dead End, Bulls Gap	0.20	0	14	PVD	18	3	
Copper Ridge Road	Sweet Creek Road	Hwy 70, Clinch Commen	2.70 Deed		14 ember 5	ASP , 1969	18	3	<b>-</b>
Coran Road	Hwy 70	Dead End, Persia	0.70	0	16	PVD	20	2	
Corbin Heights	11 W	Dead End, Rogersville Commen	0.20 Deed		20 ember 5	PVD , 1969,	24	1	
Country Estates Road	Devil's Nose Rd.	Dead End Commen	0.30 Deed	) 50 ed : Sep	16 ot. 2001	GRV	20	2	
Country Lane	Fudges Chapel Road	Elm Springs Rd. Church H	II 0.86	50	16	ASP	20	2	
County Line Road	Hwy 11W	County Line, Mooresburg Commen	0.50 Deed		22 c. 05,196	ASP	26	1	
County Line Road	Bulls Gap Road	Stagecoach Road, Bulls Gap	0.60	0	14	PVD	18	3	

Road		Beginning/Ending		Length (MI)	ROW	Surf Width	Surf Type	Roadbed	Class
County Line Road	Slate Hill Road	County Line,	Mooresburg	2.40	50	20	ASP	24	1
			Comment	Deede	d : Dec	. 05,196	9		
Coward Road	Big Hill Road	Old 11 W,	Mooresburg	0.50	30	16	ASP	20	2
			Comment	Deed	July	10, 1972	2,		
reek Road	Mt. View Road	River Road,	Church Hill	0.90	30	20	ASP	24	1
			Comment	Resurf	aced-1	996- \$ 3	0,651.4	5 Deed:01	I-30-1970
rigger Road	Cantrell Road	Dead End,	St. Clair	0.30	50	12	PVD	16	3
			Comment	Deed		January	30, 196	<b>31</b> ,	
ross Road	South Johnson	North Johnson,	Rogersville	0.20	50	14	ASP	18	3
			Comment	Resurf	aced A	ugust 20	09- 493	356.21	
ross Valley Road	Carter Valley Road	11 W	Church Hill	2.20	50	21	ASP	25	1
			Comment	Resurf	aced -1	1997 \$ 9	5,236.2	0 Deed:12	2-05-69.
Supp Hollow Road	Old Hwy 70	Dead End		0.50	50	14	PVD	18	3
			Comment	Deed	- June	25, 196	64,		

Road	В	eginning/Ending		Length (MI)	ROW	Surf Width	Surf Type	Roadbed	Class	
D										
Damon Lane	Hwy 66	Dead End,	Rogersville Comment	0.20 Deede	50 d : Dec	12 c. 21,199	PVD 9	16	3	
				Doodo	<b>a</b> . Doc	2. 21,100	J			
Darrell Drive	Big Oak Road	Dead End, Mt	. Carmel Comment	0.15 County	0 / Maint	14 ained Rd	PVD I.	18	3	
David Drive	Stubblefield Road	Cemetery, M	Mooresburg	0.20	50	12	PVD	16	3	
Davis Circle	Skyview Drive	Dead End,	Rogersville	0.10	0	22	ASP	26	1	
Davis Court	Red Hill Road	Dead End,	Surgoinsville	0.10	0	14	PVD	18	3	
Davis Drive	Petersburg Road	Dead End,	Rogersville	0.70	0	14	PVD	18	3	
Davis Road	Clinch Valley Road	Dead End,	Clinch Comment	0.20 Deed:	50 2-18	12 3-1971.	PVD	16	3	
Davis Road	Old Union Ave	Dead End,	Church Hill	0.40	0	14	PVD	18	3	
Dawn Lane	Old Mill Road	Cul-de-Sac	Comment	0.30 Approx	50 red by	20 County C	ASP	24	1 iary 23rd,2	006
			•	, (pp. 0)	,	oodiii, c	, o i i i i i i i i i i i i i i i i i i	oloii. oane	idi y 2010,2	.000.
Dean Road	County Line Road	Dead End,	Mooresburg Comment	2.10 Deede	50 d : Mai	15 ch 14,19	PVD 96	19	3	
Debord Road	Gravely Valley Road	Dead End, (	CLINCH	0.10	30	12	PVD	16	3	
		5000 2710,	Comment	March			1 40		J	
Deerfoot Circle	Old Hwy 11W	Dead End w/75 Cul de Sac.	ft Turn Around	0.20	50	20	ASP	24	1	
			Comment	1.) 06-	23-200	8 Accep	ted by	County		
Delph Lane	County Line	Dead End,	Mooresburg	0.40	0	14	PVD	18	3	
Dennis Lane	Hwy 70	Hwy 70,	Rogersville Comment	0.40 Deed :	30 Dece	10 ember 05	GRV ,1969	14	4	
Derrick Road	Caney Valley Road	Dead End,	Rogersville	0.40	0	14	PVD	18	3	
Devils Nose Road	Hwy 70 North	Dead End,	Rogersville Comment	3.10 Deed :	50 Sep	18 tember 3	PVD 0, 1969	22	2	

Road	Beginnin	g/Ending		Length (MI)	ROW	Surf Width	Surf Type	Roadbed	Class
Pickerson Lane	Cross Valley	Dead End,	Church Hill	0.30	30	14	PVD	18	3
			Comment	R.O.W	. Deed	called fo	or .5 mil	es.@.3/10	)- farm.
tickerson Lane (Extension)	Off Cross Valley.@ end of .3/10th -	Culd-a-sac Area	Church Hill	0.20	50	18	PVD	24	1
			Comment	Approv	ed by	County C	Commis	sion Nov.2	27th,2006
Dickerson Road	Clicktown Road	Dead End,	Mt Carmel	0.40	30	12	GRV	16	3
			Comment	Deed	: Nove	nber 20,	1963,		
oc Kite Road	Kite Road	Dead End,	Persia	0.40	0	14	PVD	18	3
oc Lawson Road	Wolfe Road	Dead End, Clir	nch	0.30	0	12	PVD	16	3
Oodge Drive	11 W North	Dead End,	Rogersville	0.20	0	24	PVD	28	1
ogwood Lane	Center Pumpkin Valley Road	Dead End,	Clinch	0.15	50	14	PVD	18	3
			Comment	Deed	Augus	st 29, 19	95.		
Dogwood Lane	Lee Valley Road	Dead End	St. Clair	0.40	0	14	PVD	18	3
Polphin Road	Slate Hill Road	Dead End	Mooresburg	0.15	50	12	PVD	16	3
			Comment	Deed:	Decer	nber 5, 1	1969,		
Oonald Morelock Road	McMillian Road	Dead End	Beech Creek	0.10	0	14	PVD	16	3
Poolittle Road	Cam Kirk Road	Thorps Chapel,	St. Clair	1.40	0	14	PVD	18	3
Potson Lane	Fairview Lane	Dead End,	Church Hill	0.80	0	18	PVD	22	2
Dove Road	Bean Road	Dead End,	Lakeview	0.10	0	12	PVD	16	3
Orinnon Lane	Hwy 66	Dead End,	Clinch	0.30	30	12	PVD	16	3
			Comment	Deede	d : Jan	03,1956	3		
Orinnon Lane	Clinch Valley	Dead End,	Clinch	0.50	30	10	PVD	14	4
			Comment	Deede	d : Jan.	03,1956	5		
Drinnon Road	Mountain Valley Road	Dead End,	Clinch	0.50	30	11	₽VD	15	4
			Comment	Deed :	May (	04, 1962	,		
ru Hanes Road	Old Hwy 70	New Hwy 70,	Persia	1.60	0	16	ASP	20	2

Road	Beginning/Ending				ROW	Surf Width	Surf Type	Roadbed	Class
Dry Gap Road	Caney Valley Road	Dead End,	Surgoinsville Comment	0.40 Deed	0 Octob	14 per 26, 19	GRV 990,	18	3
Dunkard Church Road	Mt. View Road	To Private Drive	, Church Hill Comment	0.20 Deede	50 d : July	12 25,1996	PVD	16	3
Durham Way Road	West Caney Creek Road	Dead End,	Rogersville	0.15	50	20	PVD	24	1
Dye Road	Goshen Valley Road	Dead End,	Church Hill	0.30	0	16	ASP	18	2
Dyer Road	Walker Church Road	Dead End,	St. Clair Comment	0.20 D <b>eed</b>	30 May 15	14 5, 1963,	PVD	18	3
Dykes Road	Goshen Valley Road	Christian Bend,	Church Hill Comment	1.10 Deed:0	30 01-09-'6	17 67.Resur	ASP faced 2	20 006 <b>\$ 4</b> 8,	2 1 <b>4</b> 5.00

Road		Beginning/Ending		Length (MI)	ROW	Surf Width	Surf Type	Roadbed	Class	
E										
Eagle Crest Drive	Old Hwy 11-W	Dead End .	Lakeview	0.20	50	20	PVD	24	1	
			Comment	Approv	ved by	County	Commis	sion Aug	23,2004	
Eagle Drive	Golf View	Bridie Drive,	Rogersville	0.20	0	18	ASP	22	2	
Early Branch Road	Grassy Creek Road	Hwy 347,	Beech Creek	2.70	50	18	PVD	20	2	
,			Comment	Deed /	Aug 8,	1972,				
East Madeline Lane	Madeline Lane	Dead - End	Surgoinsville	0.10	50	20	ASP	24	1	
			Comment	Accep	ted by	County	Ct.: Nov	26th,200	7	
East Pumpkin Valley	Hancock County Line	Hwy 70,	Edison	2.40	0	16	PVD	20	2	
Ebbing Flowing Springs Road	Bear Hollow Road	Old 11 W,	Rogersville	1.20	30	14	ASP	18	3	
Ed Mowell Road	Ward Road	Dead End,	Church Hill	0.20	0	10	PVD	14	4	
Edgar Trent Road	Buzzard Roost Rd	Dead End Bulls Gap		0.10	30	18	PVD	20	1	
Edgewood Church Road	Tunnell Hitl Road	Dead End	Rogersville	0.10	0	12	PVD	16	3	
Edison Road	Harlin Road	Dead End	Rogersville	0.30	50	12	PVD	16	3	
			Comment	Deed	Febru	ary 28,	1996,			
Eedmont Court	Stanley Valley Road	Dead End.	Surgoinsville	0.30	0	22	ASP	26	1	
	,,	,	Comment	5-46-2	012 Pe	er Gay a	t 911 thi	s road is E	Eedmont Co raphics.kjc	ourt and
Elbow City Road	Camelot	Back to San	ne,	0.40	60	14	PVD	18	3	
		Rogersville								
Elizabeth Drive	Thompson Road	Dead End	St. Clair	0.50	50	20	PVD	24	1	
			Comment	Deede	ed : Dec	c. 18,200	01			
Elkins Road	Hecktown Road	Dead End,	St. Clair	0.80	50	20	PVD	24	1	
			Comment	Deed	: April	8, 1986	,			
Elkins, Harold Road	11 W Hwy	Dead End,	Mooresburg	0.20	30	11	PVD	15	4	
			Comment	Deed	: Dece	ember 5	1969,			
Elkton Lane	Hwy 66 North	Dead End,	Rogersville	0.20	0	12	PVD	16	3	

Road	Beg	inning/Ending		Length (MI)	ROW	Surf Width	Surf Type	Roadbed	Class
Ellis Lane East	Indepence Road	Cooper Road	Mt. Carmel	0.70	60	14	PVD	24	3
			Comment	Deed:	Septe	mber 27	', 1972,		
Elm Springs Road	Church Hill City Limits	Carter Valley	Church Hill	1.20	50	21	ASP	25	1
			Comment	Resurf	aced 08	3-30-199	96 - \$21	8,663.96	
Ely Road	Melinda Ferry Road	Back to Same,	St. Clair	1.20	50	16	PVD	20	2
			Comment	Deede	d: Aug	, 24,197	70		
English Road	HWY 113	Shirley Drive		0.50	50	20	ASP	24	1
			Comment	10-27-2	2008 A	ccepted	as Cou	nty Road.	
Ensor Road	Christian Bend Road	War Valley Rd.	Church Hill	2.45	0	24	ASP	28	1
			Comment	Deed:	Augus	24, 197	70,		
Epling Blvd.	Isenberg Lane	Dead End	Mooresburg	0.10	50	21	ASP	25	1
			Comment	Deede	d : Mar.	26,200	1		
Evelyn Henard Road	Big Springs Road	Dead End	Rogersville	0.10	0	10	PVD	14	4
Everhart Road	South Fork Branch Road	Born, Bood	Bulla Con	0.50	0	40	D) (D)	20	_
Everilait Noau	South Fork Branch Road	Berry Road,	Bulls Gap	0.50	0	18	PVD	22	2
Ewing Road	Tuggle Hill	Dead End at Ga	te, Rogersville	0.20	0	12	PVD	16	3

Road	E	Beginning/Ending		Length (MI)	ROW	Surf Width	Surf Type	Roadbed	Class	
<b>F</b>										
F. Harris Road	Rocky Hill Road	Dead End,	St Clair Comment	0.30 Deeded	30 d : Dec	12 . 05,196	PVD 89	16	3	
Fairview Lane	Payne Ridge Road	Carter Valley	Church Hill Comment	0.60 Deeded	30 d:Sep	18 t. 21,19	PVD <b>72</b>	22	2	
Fanny Collins Road	Grassy Creek Road	Dead End,	St Clair	0.15	0	12	PVD	16	3	
Ferrell Lane	Meadow View Road	Dead End,	Rogersville	0.20	0	14	PVD	18	3	
Ferry Road	Lee Valley Road	Dead End,	St. Clair	0.20	0	12	PVD	16	3	
Ferry Road	Old 11 W Road	Rail Road,	Surgoinsville	0.20	0	12	PVD	16	3	
Fiddler Lane	Golden Road	Dead End,	Surgoinsville	0.65	0	18	PVD	22	2	
Fields Gap Road	Virginia Line	Caney Valley L Surgoinsville	.оор,	0.40	0	16	ASP	20	2	
Fields Road	347 State Route	Dead End,	Beech Creek	1.00	0	14	PVD	14	3	
Filchock Road	Spruce Pine Road	Dead End,	Mooresburg Comment	0.30 Deede	50 d:Feb	12 .28, 199	GRV 98	16	3	
Fire Hall Drive	Old Persia Road	Dead End		0.40	0	12	PVD	16	3	
			Comment	Resurfa	aced(	08-23-19	991,\$4,2	250.00		
Fire Tower Road	Heck Hollow Road	Dead End,	Persia Comment	1.40 Deed:	30 Augus	12 t 23, 19	GRV 82,	16	3	
Fire Tower Road	Off Hwy 31	Dead End,	Mooresburg	1.50	0	14	PVD	18	3	
Fisher Creek Road	Cave Springs Road	Hickory Cove F	Rd, Surgoinsville  Comment	3.70 Deede	50 d : July	14 18,197	PVD 5	18	3	
Flatwood Lane	Webb Road	Dead End,	Rogersville	0.40	50	12	PVD	16	3	
Flora Ferry Road	Flora Ferry Road	Hwy 66	Rogersville Comment	1.90 Deed :	40 March	16 3 22, 190	ASP 66	20	2	
Flora Lane	Beaver Lane	Sewer Plant,	Rogersville	0.30	0	12	ASP	16	3	

Road		Beginning/Ending		Length (MI)	ROW	Surf Width	Surf Type	Roadbed	Class		
Flora Road	Hwy 66	Dead End,	Rogersvilel	1.80	50	16	PVD	20	2		
			Comment	Deed:	Octob	er 8, 198	37				
Ford Lane	New Canton Road	Dead End,	Church Hill	0.20	0	14	PVD	18	3		
			Comment	Deed:	Noven	nber 22,	1994,				
Forest Hills Road	Hwy 66	Dead End,	Rogersville	0.40	0	18	ASP	22	2		٠
Forest Road	Morning Side Drive	Dead End,	Persia	0.15	0	14	PVD	18	3		
Forestview Drive	11 W	Dead End,	Surgoinsville	0.40	0	18	PVD	22	2		
Fork Branch Road	Hwy 66	Old Hwy 66,	Persia	1.00	50	18	ASP	22	2		
			Comment	Deede	d : Aug	. 31,198	1				
Form Rite Way	Phipps Bend Road	Dead End,	Surgoinsville	0.30	50	22	ASP	26	1		
		Comment County Court 01/28/2002									
Foster Road	Off Ely Road	Dead End,	St. Clair	0.15	40	12	PVD	16	3		
Foster Road	New Salem Road	Dead End,	Choptack	0.75	40	14	PVD	18	3		
			Comment	Deed :	Janu	iary 14,	1963				
Fox Den Road	Webster Valley Road	At the Gate,	Rogersville	1.10	0	12	PVD	16	3		
Fox Lane	Adams Lane	Dead End	Mooresburg	0.70	0	12	PVD	16	3		
Fox Run Road	Petersburg Road	Dead End,	Rogersville	0.30	0	22	PVD	26	1		
			Comment	6/04/2	008-Sp	eed limit	set at 3	30 M.P.H.			
Franisco Lane	Mt. Pleasant Road	Carter Valley	Rd. Church Hill	0.40	0	16	PVD	20	2		
Front Orial Dand	Din Hill Dane	Dond Fod	******	0.00		4.		40	_		
Frank Orrick Road	Big Hill Road	Dead End	Mooresburg Comment	0.20 July 19	0 993	14	PVD	18	3		
				·							
Freeman Road	Hwy 70	Dead End,	Rogersville	0.10	0	12	PVD	16	3		
Freeman Road	Summitt Hill Road	Dead End,	Bulls Gap	0.50	0	12	PVD	18	3		
Frisco Street	Carolina Street	Dead End,		0.25	0	22	ASP	26	1		
			Comment	20 MP	H Spee	d Limit -	11/26/2	007. C.C1	.Mainta	ined Rd	

Road	Beginning/Ending			ROW	Surf Width	Surf Type	Roadbed	Class	
Frisco Yard Road	Bìg Oak Road	Virginia State Line, Mt. Carmel (City)	0.30	0	14	PVD	18	3	
		Comment	City to	ok road	in 2005				
Frontage Road	Hwy 70 North	Dead End , Rogersville	0.30	0	20	PVD	24	1	
		Comment	6/01-\$2	25,000.	H.Elec.8	& B-Sou	th & Surv	ey.Entrance.	
Frost Lane	Clouds Creeks Road	Dead End , Lakeview	0.10	0	12	PVD	14	3	
Frost Road	Gravely Valley Road	Dead End, Edison	0.40	0	12	PVD	16	3	
Frost Road	Fishers Creek Road	Hickory Cove Rogersville	2.50	0	14	PVD	18	3	
Fudges Chapel Road	Carter Valley Road	Hwy 11 W, Church Hill	2.10	0	16	ASP	20	2	
Futuristic Road	Off 11 W	Dead End, Mooresburg	0.20	40	24	ASP	28	1	
		Comment	Deed:	Janua	iry 11, 19	973,			

Road	Begin	ning/Ending		Length (MI)	ROW	Surf Width	Surf Type	Roadbed	Class	
Galbraith Springs Road	11 W State Route	Dead End,	Lakeview	0.80	0	14	PVD	18	3	
Garden Road	Topo Hill Drive	Dead End,	SURGOINSVILLE	0.10	0	18	ASP	22	2	
Gardner Road	Hwy 347 State Route	Dead End,	Beech Creek	0.30	0	12	PVD	12	3	
Gary Bell Road	Hwy 66 North	Dead End,	Clinch	0.20	0	12	PVD	16	3	
Gate Road	Caney Valley Road	Gate at Mai	lbox, Surgoinsville	0.40	0	10	GRV	14	4	
Gateway Lane	Morning Star Road	Dead End,	Church Hill Comment	0.10 Deed:	50 Februa	14 ary 10,	PVD 1997,	18	3	
Gatewood Road	Lone Oak Road	Dead End,	Surgoinsville Comment	0.70 Resurf	0 aced 20	14 005-\$ 21	ASP 1,763.52	18	3	
Geiger Road	Phipps Bend Road	Dead End,	Surgoinsville Comment	0.30 County	50 / Court	24 : Jan. 2	PVD 8, 2002	28	1	
Gene Derrick Road	Caney Valley Road	Dead End	, Surgoinsville	0.06	0	14	PVD	18	3	
Gentry Hollow Road	Barrett Hollow Road	Dead End,	Church Hill	0.20	30	14	PVD	20	1	
George Allen Road	Stanley Valley Road	Bray Road,	Rogersville	1.40	50	14	PVD	18	3	
Gibbons Road	Payne Ridge Road	Dead End	Church Hill Comment	0.40 Deed	50 July 17	16 ', 1962,	PVD	20	2	
Gibson Town Road	Kyle Valley Road	Dead End,	Clinch	2.00	0	12	PVD	16	3	
Gillian Creek Road	Fishers Creek Road	Dead End	Rogersville Comment	0.20 Deed:	30 Marc	12 h 10, 19	PVD 970	16	3	
Gillian Road	Ebbing Flowing Springs Road	Dead End,	Rogersville Comment	0.10 Deed	30 Decem	12 nber 05,	PVD 1969,	16	3	
Gills Chapel Road	11 W South	Dead End,	Lakeview	0.30	0	22	ASP	26	1	
Glendale Drive	Carters Valley Sr-346	Dead End,	Church Hill Comment	0.25 Deede	50 d : Apri	16 il 27, 19	PVD 99.	20	3	

Road	_	nning/Ending		Length (MI)	ROW	Surf Width	Surf Type	Roadbed	Class
Glenn Spoons Road	Lakemont Drive	Dead End,	Lakeview	0.20	0	13	PVD	17	3
Goan Circle	Skyview Drive	Dead End,	Rogersville	0.10	0	20	ASP	24	1
Goans Road	Beech Grove Road	Dead End,	Bulls Gap Comment	0.70 Deed	50 Decem	20 nber 7, 1	PVD 1972	24	1
Golden Road	Red Hill Road	Dead End,	Sourgoinsville Comment	0.30 Deed:	50 Nove	16 mber 17	ASP 7, 1986,	20	2
Golf View Road	Guntown Road	Dead End,	Rogersville	0.30	0	20	ASP	24	1
Gonce Hollow Road	Little Pmpkin Valley Road	Hwy 70, C	LINCH Comment	2.00 Deed:	30 Septe	14 ember 1	PVD 4, 1951	18	3
Goodson Road	Tarpine Valley Road	Dead End,	Rogersville Comment	0.20 Deed:	50 Decer	14 mber 5,	PVD 1969,	18	3
Gordon Road	Poor Valley Road	Dead End,	Rogersville Comment	0.20 Deede	30 d: April	12 13,197	PVD	16	3
Goshen Valley Road	State Route 347	Hwy 11 W,	Church Hill Comment	12.70 Deede	50 <b>d</b> : <b>11</b> -1	22 1 <b>3-'</b> 64 - 1	ASP Resurfa	26 ced \$ 302	1 .,457.46
Grandview Road	Carter Valley Road	Dead End	Church Hill	0.40	0	18	ASP	22	2
Granview Lane	Arrington Dr.	Dead End,	Lakeview	0.30	0	22	ASP	26	1
Grassy Creek Road	Goshen Valley Road	Mt. View Roa Creek	d, Beech	7.10 Deed:	30 May 1	18 5, 1963	ASP	22	2
Grassy Valley	Mt Zion Church Road	Hamblen Co		3.30 Deed:	50	18 CH 27,19	ASP	22	2
Gravely Valley Road	Stanley Valley Road	Carter Valley Surgoinsville	Comment	2.10 Deede	50 d : Sen	20 et. 24,19	ASP	24	1
		·14 ==			·				
Gravely Valley Road	Sweet Creek Road	Hwy 70,	Clinch Comment	4.70 Deede	30 d : 04-2	14 20-1970	PVD	18	3

Road	Beginning	/Ending	Length (MI)	ROW Surf Widt		Roadbed	Class	
Gray Lane	Dykes Road	Dead End, Church Hill	0.40	50 18	PVD	22	2	
		Comm	ent Deed	June 29, 19	99,			
Gray Road	River Road	Dead End, Goshen Valle	ey 0.40	30 6	PVD	20	4	
		Comm	ent Deed;	December	5, 1969,			
Green Acres	Old Hwy 66	Dead End, Persia	0.30	0 20	ASP	24	1	
Green Road	Clinch Valley Road	Dead End, Clinch	0.50	30 14	PVD	18	3	
		Comm	ent Deed I	March 22, 19	966,			
Green View	Lawson Road	Hwy 66, Bulls Gap	0.50	50 15	PVD	18	2	
		Comm	ent Deed-	Aug. 24,199	9			
Greene Road	Buzzard Roost Road	Dead End, Bulls Gap	0.20	0 16	PVD	20	2	
Greenland Park Road	Kingsport Press Road (Park Road)	Dead End, Church Hill	0.30	50 16	PVD	20	2	
		Comm	ent Deeded	i : May 15,19	975			
Greenview Drive	Robertson Creek Road	Dead End, Bulls Gap	0.30	50 14	ASP	18	3	
		Comm	ent Deed	February 8,	1999,			
Greenwood Street	SHADY LANE	Dead End, Persia	0.30	0 20	ASP	24	1	
Greer / Johnson Road	Stanley Valley Road	Dead End Surgionsville	0.10	0 14	PVD	18	4	
Grigsby Road	11 W North	Pyne Road, Lakevie	w 0.20	30 13	PVD	17	3	
•		Comm	<i>ent</i> Deeded	l : Dec. 13,1	972			
Grigsby Road	Hwy 11 W	Dead End, Lakeview	0.55	0 14	PVD	18	3	
Grigsby School Road	Kite Road	Old Hwy 66, Persia	1.40	50 16	PVD	20	2	
		Comm	ent Deed:	February 1	8, 1986,			
Gulley Road	Long Town Road	Phillip Town Road St. C	lair 1.20	50 14	PVD	18	3	
		Comm	ent Deed: I	November 1	6, 1972,			
Guntown Road	McKinney Chapel Road	Colonial Road, Rogersy	ville 1.70	30 20	ASP	24	1	
		Comm	ent Deeded	l : 12-09-196	39			
Guthrie Gap Road	Church at County Line	Hwy 66, Bulls Gap	1.50	0 18	PVD	22	2	
•	•	· ·		-	_			

Road	Be	ginning/Ending	Length (Mi)	ROW	Surf Width	Surf Type	Roadbed	Class	
<b>H</b>							•		
H. C. Manis Road	Goshen Valley Road	Dead End, Church Hill	0.35	5 0	10	PVD	14	4	
H. Wright Road	County Line Road	Dead End, Moores	burg 0.30	0	12	PVD	16	3	
H.E.Goan Road	Beech Grove Road	• ,	Gap 0.60 nment April	0 28, 1997	16 7	PVD	20	2	
Hagan Reynolds Road	Hwy 70	Old Hwy 66 Persi	0.20	0	20	ASP	24	1	
Hagood Circle	Old Hwy 11 W.		oview 0.30		18 10, 1975	ASP	22	2	
Hagood Road	Old Persia Road	Dead End Persi	a 0.10	0	18	ASP	22	2	
Haley Drive	Brooks Pointe	Dead End, Rogersvi	le 0.10	0	24	ASP	28	1	
Hammond Ave.	Mt Carmel City Limits	Mt. Carmel City Limits, Carmel	Mt. 0.50	0	20	ASP	24	1	
			nment 2007	-\$31660	.00 2009	9-repav	ed \$15,43	1.51	
Hammond Road	Off 347		nment Deed		12 25, 196	PVD 4,	12	3	
Harbor Drive	11 W State Route	Dead End, Moore	sburg 0.20	0 0	22	ASP	26	1	
Harlan Road	HWY 11 W		0.40 nment Deed		20 i. 21,199	ASP 9	24	1	
Harmony Court	Whispering Oaks Sub	Dead End, Rogers	rille 0.10	0 0	21	ASP	25	1	
Harrell Court	Surgoinsville Road	Dead End Surgoins	ville 0.10	0	14	PVD	18	3	
Harris Hollow Road	347 State Route Hwy	Dead End, Beech C	reek 0.50	0	14	PVD	18	3	
Harris Town Road	Clemons Road	Bulls Gap-St. Clair S	. Clair 1.80	0	20	PVD	24	1	
Haun Road	Church Road	'	nrch Hill 0.70		14 mber 05,	PVD 1969,	18	3	
Hawkins Road	Goans Drive	Dead End, Bulls Con	•		20 ary 09, 1	PVD 999,	24	1	

Road	_	nning/Ending		Length (MI)	ROW	Surf Width	Surf Type	Roadbed	Class	
Hawthorne Road	11 W State Route Road	Dead End,	Surgoinsville	0.60	30	18	PVD	22	2	
			Comment	Deede	d : Mai	rch 24,19	956			
Hayes Road	Pleasant Hill Road	Dead End,	Bulls Gap	0.20	50	12	PVD	16	3	
			Comment	Deede	d : Nov	ı. 21,199	15			
Hazy Lane	Byington Road	Dead End,	Surgoinsville	0.20	0	14	PVD	18	3	
			Comment	County	Maint	ained Ro	i.			
Heck Branch Road	Spruce Pine Road	New Life Road,		2.00	0	14	PVD	18	3	
		Mooresburg	Comment	Deed	Februa	ary 17,	1981,			
Heck Hollow Road	Old Hwy 66	Hwy 70,	Rogersville	3.90	30	16	ASP	20	2	
LICON LIGHTOW TODA	Sid i iiiy oo	,,,,,,,,,,	Comment	Deed:		ary 12, 1	_		-	
Heck Road	Mooresburg Springs Road	Dead End,	Mooresburg	0.20	0	12	PVD	16	3	
Heck Town Road	Melinda Ferry Road	Thorps Chapel	St. Clair	1.20	50	16	ASP	20	2	
TIECK TOWIT TOAG	Monida Fony Road	morps emaper	Comment	Deed:		mber 05			-	
Heiskell Trent Road	Buzzard Roost Road	Dead End		0.11	30		PVD	22	1	
			Comment	Deed 1		1969	_			
Helton Road	East Pumpkin Valley Road	Dead End,	Eidson	0.80	0	10	PVD	14	4	
Helton Hollow Road	Carpenter Circle Road	Dead End,	Rogersville	0.20	0	14	PVD	18	3	
Helton Lane	Big Hill Road	Hwy 31,	Mooresburg	0.40	0	20	ASP	24	1	
Henard Chapel Road	Marie Lane	Big Springs ,	Rogersville	0.25	0	18	ASP	22	2	
Henard Lane Road	Big Springs Road	Dead End,	Rogersville	0.10	30	11	PVD	15	1	
			Comment	Deed:	Dece	ember 05	5, 1969,			•
Henard Road	Big Springs Road	Henard Church	, Rogersville	0.75	30	16	ASP	20	2	
Henard Town Road	Big Springs Road	Dead End,	Rogersville	0.10	30	12	PVD	16	3	
	• •		Comment	Deed E	Book 1	78 page	81			
Henard, B. Road	Henard Road	Dead End,	Rogersville	0.20	30	10	PVD	14	4	
			Comment	Deed:	Dece	mber 05	, 1969			

Road	•	ing/Ending		Length (MI)	ROW	Surf Width	Surf Type	Roadbed	Class	
Henry Road	Hwy 70 South State Road	Dead End,	Persia	0.10	0	10	PVD	14	4	
Henry, Kirk Road	Thorps Chapel Road	Dead End,	St. Clair	0.20	0	12	PVD	16	3	
Herbert Lane	Whitaker Road	Dead End,	St. Clair Comment	0.30 Deed:	50 Septe	14 ember 2	PVD 7, 1988,	18	3	
Heritage Drive	Zion Hill Road	Colonial Dr.,	Surgoinsville	0.30	0	24	ASP	28	1	
Herron Cemetery Road	War Creek Road	Dead End,	Clinch Comment	1.50 Deed:	50 Augus	10 st 31, 19	PVD 179	14	4	
Hickman Hill Road	Stanley Valley Road	Dead End,	Rogersville Comment	0,15 Deed:	30 Augu	14 ust 24, 1	PVD 970,	18	3	
Hickman Hollow Road	Housewright Hollow Road	Dead End, Su	irgoinsville Comment	1.50 Deede	30 d : Juni	14 e 13,196	PVD 86	18	3	
Hickory Cove Road	Hwy 70 State Route Road	Caney Valley,	Rogersville Comment	8.00 Deede	50 d : 196	18 6-Resur	ASP faced 2	22 005- <b>\$2</b> 53,	2 970.	
Hickory Hills Road	Carter Valley Road	Morning Star ,	Church Hill	1.70	0	18	ASP	22	2	
Hickory Nut Lane	Big Hill Road	isenburg Rd.,	Mooresburg	0.90	0	14	PVD	18	3	
Hicks Place	HWY 66 NORTH	Dead End, C	LINCH Comment	0.80 Deede	30 d : Dec	12 . 5,1969		16	3	
Hicks Road	Hwy 70	Dead End,	Rogersville Comment	0.40 Deed:	30 Dece	14 mber 05	PVD 5, 1969,	18	3	
Hicks Road	Clouds Creek Road	Dead End,	Lakeview	0.75	30	14	PVD	18	3	
Hidden Valley Drive	Hidden Valley Road	Old 11 W	Rogersville	0.30	0	20	ASP	24	1	
Hidden Valley Road	Ebbing Flowing Springs Road	Old 11 W,	Rogersville	1.00	0	22	ASP	26	1	
High Rock Road	Fishers Creek	Dead End,	Rogersville Comment	0.90 Deede	30 d : Sep	14 t. 04,191	PVD 70	18	3	
Hileman Drive	Hwy 31 State Route Road	Dead End,	Mooresburg Comment	0.30 Deede	30 d : Nov	18 . 19,197	PVD	22	2	

Road	•	nning/Ending		Length (MI)	ROW	Surf Width	Surf Type	Roadbed	Class	
ill Top Loop	Hwy 70 State Route Road	Dead End,	Persia	0.30	0	20	ASP	24	1	
ipshire Hollow Road	Old Stage Road	Dead End,	Surgoinsville Comment	1.20 Deed:	50 Janu	14 ary 12, 1	PVD 1999,	18	3	
oard Lane	New Canton Road	City Limits,	Church Hill	0.30	0	16	ASP	20	2	
oard Road	Kite Road	Dead End,	Persia Comment	0.40 Deed:	30 Sept	11 ember 1	PVD 8, 1964	15	4	
og Lot Road	Poor Valley Road	Hwy 94,	Rogersville	1.60	0	16	PVD	20	2	
olcomb Place	Glenn Spoons Road	Dead End,	Lakeview	0.10	0	12	PVD	16	3	
olliston Mills Road	11 W State Route Road	Hwy 11 W	Church Hill	1.00	0	30	PVD	34	1	
olly Road	11 W State Route Road	Johnson Road,		0.55	50	14	PVD	18	3	
		Mooresburg	Comment	Deede	d : July	23,1990	0			
olston Ave.	River Road	Dead End,	Church Hill	0.20	0	12	PVD	16	3	
olston Lane	Holston St.	Dead End,	Mt. Carmel	0.20	0	14	PVD	18	3	
- loiston Terrace	Mc Kinney Chapel Road	Dead End,	Rogersville Comment	0.90 Deed:	50 Decei	22 mber 07,	ASP , 1972,	26	1	
lolston View Drive	Thorps Chapel Road	Hwy 66 South,	Rogersville Comment	0.50 Deede	40 d : Jan	18 . 11,197	ASP 3	22	2	
loneycutt Road	Longs Bend Pike Road	Dead End,	Surgoinsville Comment	1.70 Deed:	50 Decer	16 mber 05,	PVD , <b>1</b> 969,	20	2	
lope Road	Hwy 66 State Route Road	Dead End,	Rogersville Comment	0.20 Re-Pa	40 ved \$1	14 1226.99	PVD	18	3	
lorace Trent Road	Drinnon Road	Dead End,	Clinch	0.10	0	12	PVD	16	3	
lorne Cemetery Road	Stanley Valley Road	Dead End,	Rogersville Comment	0.10 Deed:		14 ary 23, 1	PVD 1996,	18	3	
lorner Lane	Johnson Road	Dead End,	Mooresburg  Comment	0.30 Deed	50 Decen	14 nber 05,	PVD 1969.	18	3	

Road	Beginnin	g/Ending		Length (MI)	ROW	Surf Width	Surf Type	Roadbed	Class	
Horseshoe Bend Road	Price's Grove	Dead End,	St. Clair	1.40	50	18	PVD	22	2	
			Comment	Deed:	Jun	ie 22, 19	976,			
Horton Hollow Road	Hwy 66 North State Route	Dead End,	Rogersville	0.20	30	12	PVD	16	3	
			Comment	Deed	Octo	ber 08, 1	1953,			
Horton Road	Leeper Road	Dead End,	Church Hill	0.20	0	8	PVD	12	4	
Horton Road	Stanley Valley	Dead End	Surgoinsville	0.80	50	16	PVD	20	2	
Hoskins Lane	New Canton Road	Dead End,	Church Hill	0.20	0	12	PVD	16	3	
Hotel Road	Mooresburg Springs	Dead End,	Mooresburg	0.20	0	12	PVD	16	3	
Housewright Hollow	Hickory Cove Road	Stanley Valley,	Surgoinsville	2.30	50	20	ASP	24	1	
•	•	•	Comment	Deed	Marc	h <b>2</b> 6, 19	86, 200	5-76169.0	00	
Housewright Road	Old Union Road	Dead End,	Church Hill	0.10	50	12	PVD	16	3	
			Comment	Deed	Septe	ember 2	7, 1988,			
Howard Elkins Road	Thorps Chapel	Taylor Lane,	St. Clair	0.40	0	16	PVD	20	2	
Howe's Chapel Road	11 W State Route	Dead End,	Rogersville	0.20	50	16	ASP	20	2	
			Comment	Deed	April	25, 200	0,			
Hudgins Road	Berry Road	Dead End,	Bulls Gap	0.60	30	14	PVD	18	3	
			Comment	Aug. 1	3,1963					
Hugh Price Road	Lee Valley Road	Dead End,	St. Clair	0.30	30	12	PVD	16	3	
			Comment	Deede	d : Jun	e 25,196	54			
Hugh Trent Road	Sandy Valley Road	Dead End,	Rogersville	0.10	0	14	GRV	18	3	
Hughes Memorial Bridge Road	New Highway 70	Dead End		50.00	50	20	ASP	20	1	
			Comment		ed to Co mpany		/ East To	ennessee	Natural	
Hurd Road	Little Pumpkin Valley Rd.	Dead End,	Clinch	0.40	0	12	PVD	16	3	
Hurd Road	AFG Road	Smyrna Road,	Surgoinsville	0.40	30	16	ASP	20	2	
			Comment	Deed	June	25, 196	5 <b>4</b> ,			

Road		Beginning/Ending		Length (MI)	ROW	Surf Width	Surf Type	Roadbed	Class	· ·.
Hurd Road	Mt. Carmel City Limits	Carter Valley,	Mt. Carmel  Comment	0.60 Deed :	0	20	ASP	24	1	
Hyder Lane	Stoney Point Road	Dead End,	Surgoinsville	0.10	0	12	PVD	16	3	

Road	Ве	eginning/Ending		Length (MI)	ROW	Surf Width	Surf Type	Roadbed	Class	
1						• • • •				
Independence Ave.	Mt Carmel City Limits	Mt. Carmel City, Carmel		0.90	0	24	PVD	28	1	
Industrial Drive	Phipps Bend Road	Dead End,	Surgoinsville Comment	0.40 County	50 Court	24 : Jan. 2	PVD 28, 2002	28	1	
Industrial Park Drive	11 W North S-R	Dead End,	Rogersville	0.20	0	20	PVD	24	1	
Isenburg Lane	Hwy 11 W	Grainger Co. Lin Mooresburg	ie,	1.80	50	16	PVD	20	2	
			Comment	Deed	Deçe	ember	05, 1969	9, 2004-46	898.00	

Road	Beginning	_		Length (MI)	ROW	Surf Width	Surf Type	Roadbed	Class
J									
J.V. Circle	Slate Hill Road	Dead End,	Mooresburg Comment	0.65 Deed:	50 Ma	18 arch 1, 19	PVD 966	22	2
Jackie Lawson Dr	Casey Lane	Dead End		0.15	50	20	ASP	24	1
	odocy Edilo	D000 L110		0.10			,,,,,	~ '	,
Jackson Road	11 W State Route	Dead End,	Rogersville	0.20	30	14	ASP	18	3
			Comment	Deede	d : Ma	rch 01,19	966		
James Road	South Johnson Road	North Johnson	Rogersville	0.20	0	16	ASP	20	2
			Comment	Resur	faced A	August 20	009- \$9	356.21	
James Shortt Road	Old Highway	Dead End,	Bulls Gap	0.30	0	12	PVD	16	3
Jarnigan Road	Hwy 31	Petty Lane , M	looresburg	0.15	0	14	PVD	18	2
Jarvis Road	Petersburg Road	Hillcrest St.	Rogersville	0.30	0	16	ASP	20	2
Jaivis Modu	Total Daily Road	Timorost ot.	Comment		=	96- <b>\$</b> 9,5		20	-
		5 5		2.50			D. (D.	40	•
Jimtown Road	11 W North	Dead End,	Lakeview Comment	0.90 Deed:	60 lub	14 • 10, 197	PVD s	18	3
			Go,,,,,,,e,,,,	Deed.	July	10, 137	J,		
Jimtown Road (Extension)	Jimtown (.90 tenths) on Jimtown Rd.	Cul-de-sac	Lakeview	2.20	50	20	ASP	24	1
			Comment	Deede	ed : Jur	ne 26,200	06- App	roved	
Joe Helton Road	County Line Road	Dead End,	Mooresburg	0.10	0	12	PVD	14	3
John Sevier Circle	Holston Terrace Circle	Dead End,	Rogersville	0.15	0	28	ASP	32	1
Johnson Road	Clouds Creek Road	Dead End,	Lakeview	0.15	35	12	PVD	16	3
			Comment	Deed:	Feb	ruary 0	3, 1965	5,	
Johnson Road	Proffitt Ridge Road	Holly Road	Mooresburg	0.30	30	16	PVD	20	2
Somison Road	From Ridge Road	riony rioda	Comment			ne 25,196		20	2
<u> </u>						,			
Jones Cemetery Road	347 State Route	Dead End,	Rogersville	0.50	30	14	PVD	18	3
Jones Estates Drive	Carter Valley Road	Dead End,	Church Hill	0.15	50	24	ASP	28	1
			Comment	Deed:	Augu	ist 13, 19	63,		
Jones Lane	Hwy 31 State Route	Dead End,	Mooresburg	0.80	0	14	PVD	18	3

Road	Begin	nning/Ending	Length ROW Surf Surf Roadbed (MI) Width Type	Class
Jones Road	Tarpine Valley Road	Dead End, Rogersville Comment	0.10 30 12 PVD 18 Deed: December 05, 1969,	3
Jones Road	Clinch Valley Road	Dead End, Clinch Comment	0.80 50 14 PVD 18 Deed: May 14, 1996,	3
Jones Road	Carter Valley Road	Cooper Street, Church Hill Comment	1.10 30 18 ASP 22 Deed: November 17, 1986	2
Jordon Road	Spruce Pine Road	New Life Road, Rogersville	0.45 0 18 PVD 22	2
June Lane	Clinch Valley Road	Dead End Clinch Comment	0.50 30 14 PVD 18 Deeded : July 19,1968. Was Amyx Rd.	3

Road	E	Seginning/Ending		Length (MI)	ROW	Surf Width	Surf Type	Roadbed	Class	
K										
(incholoe Road	River road	River Road,	Church Hill	0.20	50	12	PVD	16	3	
			Comment	Deed:	Janua					
King Circle Road	Skyview Drive	Dead End.	Rogersville	0.10	0	20	ASP	24	1	•
Kingston Court	Landcastle Road	Dead End	Church Hill	0.15	0	20	ASP	24	1	
			Comment	Resurf	aced O	ctober 2	009- \$1	0,843.12		
Kinkead Church Road	Blevins Road	To Church,	Rogersville	0.20	0	10	PVD	14	4	
Kinkead Street	East Carter Valley Road	Frisco St.	Church Hill	0.20	0	25	ASP	29	1	
Kinley Lane	Guntown Road	Dead End,	Rogersville	0.10	50	12	PVD	16	3	
•			Comment	Deede	d : Sep	t. 15,198	36			
Kirkpatrick Cemetery Circle	Slate Hill Road	Dead End,	Mooresburg	0.20	30	14	PVD	18	3	
			Comment	Deed:	Dece	mber 5,	1969			
Kite Road	Stoney Point Road	Dead End,	Surgoinsville	1.20	50	14	PVD	18	3	
			Comment	Deede	d : 10-1	4-1976				
Kite Road	Old Hwy 66	Old Hwy 70,	Persia	2.70	50	20	ASP	24	1	
			Comment	Deed:	May 2	21, 1961				
Kitty Lane	11 W at K-Mart	Dead End,	Rogersville	0.20	0	14	PVD	18	3	
Klepper Church Road	Highway 70	Hwy 70,	Rogersville	0.30	0	12	PVD	16	3	
Klepper Est	Austin Mill Road	Dead End,	Rogersville	0.30		20	ASP	24	1	
 Knight # 1 Road	Old Hwy 66 Road	Dead End.	Persia	0.40	40	19	ASP	22	2	
•	·		Comment	Deed	Decer	nber 05	, 1969			
Knight # 2 Road	Old Hwy 66	Dead End,	Persia	0.20	40	19	ASP	23	2	
			Comment	Deed	March	26, 197	0			
Knight Lane	West Caney Creek Road	Dead End, Rogersville		0.15	0	14	PVD	18	3	
		11090134110	Comment	Januai	y 1989					

Road		Beginning/Ending		Length (MI)	ROW	Surf Width	Surf Type	Roadbed	Class	
Knox Hollow Road	Bear Hollow Road	Dead End,	Rogersville Comment	0.90 Deed:	30 Decen	1 <b>4</b> nber 05,.	PVD 1969	18	3	
Kyle Byrd Road	Highway 66	Dead Ends		1.00	30	12	PVD	16	2	
Kyle Valley Road	Hwy 70 North	Hancock Line,	Clinch	2.30	30	16	PVD	20	2	

Road	· ·	ginning/Ending		Length (MI)	ROW	Surf Width	Surf Type	Roadbed	Class
L									
La Drew Lane	Hwy 11 E	Railroad, Bul	ls Gap	0.90		14	PVD	18	3
Lake Access Road	State Hill Road	Dead End,	Mooresburg	0.30	0	14	PVD	18	3
Lake Cove Road	Slate Hill Road	Dead End,	Mooresburg	0.70	0	16	PVD	20	2
Lake Forest Road	Hwy 11 W North	Dead End	Lakeview	0.70	0	23	ASP	<b>2</b> 7	1
Lake Haven Circle	Holston Terrace Circle	Dead End,	Rogersville	0.20	0	14	PVD	18	3
Lake Road	Camelot Road	Back to same ,	Rogersville	0.20	0	12	PVD	16	3
Lakemont Drive	11 W State Route Road	Glenn Spoons	Lakeview Comment	0.60 Deede	30 d : May	20 1977	ASP	22	1
Lakeshore Circle	Timberlake Drive	To Timberlake, Rogersville		0.35	0	19	ASP	23	2
		J	Comment	County	/ Mainta	ained Rd	I.		
Lakeview Circle	Racetrack Road	Arrington Road,	Lakeview	0.55	0	22	ASP	26	1
			Comment	Co. Ma	aint. Rd	. Resurfa	aced 06	i-1992 \$ 4	1,620.
Landcastle Road	Dotson Lane	Dead End,	Church Hill	1.00	0	20	ASP	24	1
			Comment	Resurf	aced C	ctober 2	009- \$6	4,458.72	
Lands Downe Drive	Old Persia Landfill	Dead End,	Persia	0.40	50	20	ASP	24	1
			Comment	Deed:	July 1	7, 2000			
Lane Road	Cold Spring Road	Dead End,	Surgoinsville	0.40	30	14	PVD	18	3
			Comment	Deed:	Dece	ember 5,	1969		
LauderbackRoad	Grigsby School Road	Heck Hollow,	Persia	0.60	0	12	PVD	16	3
Laurel Branch Road	Hwy 94 State Route	Poor Valley Roa Rogersville	ıd,	1.60	0	16	PVD	20	2
		-	Comment	25 MP	н с.ст	.5-21-07	,		
Laurel Run Park Road	River Road	Dead End,	Church Hill	1.10	0	18	ASP	22	2
Lautner Road	Hwy 11 W State Route	Whiteorn Road, Gap	Bulls	2.20	0	16	PVD	20	2

Road	•	ning/Ending		Length (Mi)	ROW	Surf Width	Surf Type	Roadbed	Class	
Lawson Drive	Hickory Cove Road	Dead End,	Rogersville	0.40	0	14	PVD	18	3	
Lawson Hollow Road	Kyle Valley Road	Dead End.	Edison	0.15	30	12	PVD	16	3	
			Comment	Deed:	Dece	mber 05	, 1969			
Lawson Road	Bryd Creek Road	Dead End,	Clinch	0.30	0	12	PVD	16	3	
Lawson Road	West Bear Hollow Road	Dead End,	Rogersville	0.40	0	14	PVD	18	3	
			Comment	Deed:	May	14, 1996	;			
Lawson Road	Guthries Gap Road	Beech Grove,	Bulls Gap	1.40	50	16	PVD	20	2	
			Comment	Deede	d : May	14,199	6			
Lee Valley Church Road	Bingham Road	At Church	St. Clair	0.50	0	14	PVD	18	3	
Lee Valley Road	Melinda Ferry Road	Ninny Ridge,	St. Clair	3.40	50	18	ASP	22	2	
			Comment	RESUI 23,197		D 08-25	-1995-\$	206,714.0	08 Deed	ded : Sept.
Leeper Road	New Canton Road	Dead End,	Church Hill	0.10	0	12	PVD	16	3	
Leeper Road	Petersburg Road	Dead End,	Rogersville	0.20	0	10	PVD	14	4	
Leland Lane	Hickory Hill	Dead End,	Church Hill	0.20	0	15	ASP	19	3	
Lemon Road	Center Pumpkin Valley Road	Dead End,	Clinch	0.60	30	12	PVD	16	3	
			Comment	Deede	d : Jan	. 30,196	0			
Lester Cope Road	Byrd Creek Road	Dead End,	Clinch	0.50	0	10	PVD	14	4	
Lewis Lane Road	Tranbarger Road	Kingsport City	, Mt. Carmel	0.60	0	19	ASP	23	2	
Liberty Hill Church Road	113 State Route	Dead End,	St. Clair	0.20	30	12	PVD	16	3	
			Comment	Deed:	Marc	h 07, 19	55			
Light Road	347 State Route	Dead End	Beech Creek	0.90	50	16	PVD	20	2	
			Comment	Deed:	Septer	mber 19	1995			
Line Road	Woodland Road	Dead End,	Church Hill	0.10	0	8	PVD	12	4	
Lipe Lane	Hwy 70 North, Sunset Hills	Dead End,	Rogersville	0.20	30	14	ASP	18	3	
			Comment	Resurf	aced A	ugust 20	009- \$9:	356.21.		

Road	Begin	ning/Ending		Length (MI)	ROW	Surf Width	Surf Type	Roadbed	Class	
Lisenby Lane	Stanley Valley Road	Dead End,	Church Hill	0.40	0	14	PVD	18	3	
Little Carter Road	Hwy 70 South	Bear Paw Lane	Rogersville	0.50	0	12	PVD	16	3	
Little Mountain Road	War Valley Road	Dead End,	Church Hill	0.10	0	8	PVD	12	4	
Little Pumpkin Valley	Center Pumpkin Valley Road	Hwy 70,	Clinch	3.60	0	16	PVD	20	2	•
Little Spring Road	Big Springs Road	Dead End,	Rogersville	0.10	0	12	PVD	16	3	
Little War Gap Road	Clinch Valley Road	Hancock Co. Lin	e Clinch Comment	0.90 Deede	50 d : 12-0	14 02-1994	PVD	18	3	
Livesay Circle	Morgan Drive	Riley Drive,	Rogersville	0.40	0	16	ASP	20	2	
Lloyds Chapel Road	Lloyds Chapel Road	Mt. Carmel City,	Mt. Carmel Comment	0.50 Deed:	50 June :	20 25, 1964	ASP	24	1	
Locke Road	New 70 State Route	Ron Henry's	Persia Comment	0.10 Deede	30 d:May	12 7 15,1963	PVD	16	3	
Locke Road	Old Hwy 70	New Hwy 70,	Persia Comment	0.50 Deed,	30 May 1	14 5, 1963	PVD	18	3	
Logan Lane	Clemons Road	Dead End,	Bulls Gap Comment	0.30 Deede	50 d : 08-1	14 12-1997	PVD	18	3	
Lone Oak Road	Carter Valley Road	Surgoinsville Cit	y, Surgoinsville	0.60	0	17	ASP	21	2	
Long Hollow Road	City Limits	North Thurman, Surgoinsville		0.90	30	14	PVD	18	3	·
Long Hollow Road	Goshen Valley Road	War Valley Rd.	Church Hill	4.50	50	14	PVD	18	3	
Long Road	Robertson Creek Road	Hwy 113	St. Clair Comment	0.90 Deed:	30 Augu	18 ist 13, 19	ASP 963	22	2	·
Long Town Road	Hwy 113	Walker Church	Bulls Gap Comment		50 9/29/19	16 <b>9</b> 0	PVD	20	2	
Longs Bend Pike	347 State Route	Surgoinsville City Surgoinsville	<b>y</b> .	7.30	50	20	ASP	24	1	
		<del>-</del>	Comment	Deed:	July	02, 197	1			

Road	•	nning/Ending		Leng (M		ROW	Surf Width	Surf Type	Roadbed	Class
ongtown Road	Phillips Town Road	Walker Churc	h Rd. St. Cla	ir 1.	20	50	16	PVD	20	2
			Comme	t De	edec	1:12-01	1-1987			
ooney's Gap Road	Carter Valley Road	Stanley Valley Surgoinsville	<i>f</i> ,	2.	20	50	20	ASP	24	1
			Comme	t De	edec	d : May	03,2004	Re-Pa	aved 2008	8-\$322056.86
ovin Road	11 W South	Dead End,	Mooresburg	0.	70	50	14	PVD	18	3
			Comme	t De	edec	d : Dec.	05,1969	)		
ura Road	Mooresburg Springs Road	Dead End,	Mooresburg	0.	20	0	12	GRV	16	3
uster Road	Tarpine Valley Road	Hwy 347,	Rogersville	1.	40	0	15	PVD	19	3
ynch Road	Old Union Road	Dead End,	Church Hill	0.	30	0	14	PVD	18	3
yons Road	Woodland Lane	Dead End,	Church H	I 0.	15	50	14	PVD	18	3
			Comme	t De	ed:	Septer	mber 19,	1995		
_yons Road	Big Springs Road	Dead End,	Rogersville	0.	15	30	12	PVD	16	3
			Comme	t De	ed:	Decen	nber 05,	1969		
yons Road	Dykes Road	Dead End	Church Hill	0.	45	30	17	PVD	20	2
			Comme	t De	edec	d:Aug.	18,1977			

Road	Beginni	ng/Ending		Length (MI)	ROW	Surf Width	Surf Type	Roadbed	Class	
M							•			
1. Fugate Road	Petersburg Road	Dead End	Rogersville	0.10	0	12	PVD	16	3	
fadeline Lane	Bass Lane	Dead - End	Surgoinsville	0.50	50	20	ASP	24	1	
			Comment	Approv	al by C	County C	t.: Nov.:	26th,2007		
/lagnolia Road	Old Stage Road	Dead End,	Surgoinsville	0.70	0	14	PVD	18	3	
Mamie Morelock Road	347 State Route	Dead End.	Beech Creek	0.30	30	12	PVD	16	3	
fanis Road	Goshen Valley Road	Dead End,	Church Hill	0.40	30	8	PVD	12	4	
			Comment	Deed:	Dece	mber 05	, 1969			
flanis Road	Hwy 66 North	Back to Hwy 6	•	2.60	30	14	PVD	18	3	
			Comment	Deed:	Dece	ember 5,	1969			
Maple Crest Road	Watterson Gap Road	Dead End,	Surgoinsville	0.30	0	12	PVD	16	3	
Marble Hall Road	11 W State Route	11 W,	Rogersville	1.40	0	20	PVD	24	1	
Marbry Road	Hwy 70 State Route	Dead End,	Rogersville	0.20	30	14	GRV	14	3	
			Comment	Deed:	Dece	mber 5,	1969			
Marie Lane	Big Springs Road	Dead End,	Rogersville	0.20	0	12	PVD	16	3	
∕ark Road	Piney Lane Road	Dead End,	Surgoinsville	0.10	0	12	PVD	16	3	
Marlowe Road	Davis Drive	Dead End,	Rogersville	0.40	0	12	PVD	16	3	
Marshall Drive	Morrisette Chapel Road	Dead End,	St. Clair	0.40	0	12	PVD	16	3	·
Martin Lane	Old 11 W Hwy	Dead End,		0.10	0	20	ASP	24	1	
Martin Lane	Carters Valley rd w/ Turn around	Dead End (Tu	rn Around)	0.15	40	18	PVD	20	3	
Mary Trent Road	Hwy 66	Dead End,	Clinch	0.15	0	12	PVD	16	3	
Mauk Lane	Stoney Point Road	Dead End,	Surgoinsville	0.20	0	12	PVD	16		
	•		-						3	
Maxwell Road	Fork Branch Road	Dead End,	Persia	0.45	0	12	PVD	16	3	
nc Anally Lane	Old 11 W	Dead End,	Mooresburg	0.10	0	10	PVD	14	4	

Road	Begi	nning/Ending	Length (Mi)	ROW	Surf Width	Surf Type	Roadbed	Class
Mc Anally Road	New 11 W State Route	Dead End, Mooresburg	0.10	0	11	PVD	15	4
Mc Brayer Road	11 W	Dead End, Rogersville	0.10	0	12	ASP	16	3
Mc Dainel Road	Adams Lane	Midway Church , Mooresburg	0.25	30	16	PVD	20	2
		Comme	nt Deed	Dece	ember 5,	1969		
Mc Ginnis Lane	Mooresburg Springs Road	Dead End, Mooresburg	0.20		12	PVD	16	3
		Comme	nt Deed	Dece	mber 5,	1969		
Mc Makin Road	New Salem Road	Dead End, Rogersville	0.40	0	12	PVD	16	3
Mc Millian Road	Hwy 347 State Route	Gravel Road, Beech Creek	1.10	0	14	PVD	18	3
Mc Neil Circle Road	Isenburg Lane	Dead End, Mooresburg	0.90	0	18	PVD	22	2
Mc Peek Road	Frost Road	Dead End, Surgoinsville	0.25	50	12	PVD	16	3
		Comme	nt Deed	: May	27, 1993	3		
McArthur Lane	Carter Valley Road	Hurd Road, Mt. Carmel	0.25	0	25	ASP	29	1
McCloud Church Road	Old Hwy 70	Old Hwy 70, Persia	0.55	0	14	PVD	18	3
McCloud Road	Old HWY 70	Old HWY 70			12	PVD	16	0
McCullough Cemetery Road	Hwy 11 E	Hamblen Co Line Bulls Ga	0.30	0	20	ASP	24	1
McKinney Chapel Road	Hwy 66 State Route	Hwy 347 S-R, Rogersville	5.70	50	21	ASP	25	1
		Comme	nt RESI	JRFACE	ED MAY	2008.	\$426545.1	73
McLain Road	Goshen Valley Road	Rose Harris Store, Church	Hill 0.10	30	9	PVD	13	4
		Comme	nt Deed	: Jan	uary 25,	1961		
McLain Road	Hwy 347 State Route	Dead End, Beech Creek	0.15	30	12	PVD	16	3
		Comme	nt Deed	: Aug	ust 27, 1	1964		
Meadow Brook Lane	Old Hwy 11W	Dead End, Rogersville	0.30	0	21	ASP	25	1
		Comme	nt Local	ed betw	een Cla	rkdale 8	& Deerfoo	t Circle.
Meadow View Road	Pleasant Hill Road	Goans Drive Bulls Gap	0.50	0	14	ASP	18	3
		Comme	nt 2006	-Aspha	lt-\$4701	4.00		

Road	Beç	ginning/Ending	Length ROW Surf Surf Roadbed Class (MI) Width Type
Meadow View Road	Hickory Cove Road	Stanley Valley Rogersville	1.10 50 17 PVD 21 2
Memorial Boulevard	Boy Scout Camp	Lee Valley St. Clair	0.30 14 PVD 18 3
Mid Way Church Road	Hwy 31 State Route	Big Hill Road, Mooresburg  Comment	2.60 50 18 PVD 22 2 Deed: September 18, 1975
Mill Road	Old 11 W	Dead End, Mooresburg	0.20 0 12 PVD 16 3
Mill Run Road	Bulls Gap-St Clair Road	Hamblen County, Bulls Gap	0.55 0 18 PVD 22 2
Miller Wood Road	North Centeral	Lloyds Chapel, Church Hill	1.35 0 20 ASP 24 1
Millers Bluff Road	Long Bend Road	Christian Bend, Surgoinsville	3.60 0 20 ASP 24 1
		Comment	2004-134990.00
Millers Road	Hwy 347 State Route	Dead End, Beech Creek Comment	0.30 50 12 PVD 16 3 Deeded : May 08,1962
Miner Road	Center Pumpkin Valley	Dead End, Clinch	0.15 30 12 GRV 16 3
Misty View Circle	Eagle Crest Drive	Dead End. Lakeview Comment	0.20 50 20 PVD 24 1 Approved by County Commission Aug. 23,2004
Mitchell Loop Road	Choptack Road	Choptack Rd. Lakeview Comment	0.10 40 14 PVD 18 3 Deed: October 18, 1977
Mitchell Road	New Life Road	Spruce Pine Rd, Rogersville Comment	0.60 40 14 PVD 18 3 Deeded:02-21-1977
Moore Road	11 W State Route	Clover Circle, Mooresburg Comment	
Mooresburg Springs Road	Hwy 31 State Route	Big Hill Road, Mooresburg  Comment	
Moreland Circle	Clover Circle	Dead End, Mooresburg	0.10 0 12 PVD 16 3
Moreland Drive	11 W Hwy State Route	Dead End, Mooresburg	0.30 30 16 PVD 20 2
Morelock Road	Harristown Road	Dead End, St. Clair  Comment	0.50 30 12 GRV 16 3 Deed: December 05, 1969

Road	В	eginning/Ending		Length (MI)	ROW	Surf Width	Surf Type	Roadbed	Class	
Morgan Drive	Hwy 11 W North	Riley Drive,	Rogersville	0.20	30	20	ASP	24	1	
			Comment	Deed:	Augus	st 18, 19	70			
Morning Side Circle	Morning Side Drive	Back to Same,	Persia	0.20	0	18	ASP	22	2	
Morning Side Drive	Old Persia Road	Hwy 70 S-R,	Persia	0.50	0	18	PVD	22	2	
			Comment	Resurf	aced	Aug. 199	91			
Morning Star Lane	Oakalona Road	Morning Star Ro	d, Church Hill	0.40	30	18	ASP	22	2	
Morning Star Road	Carter Valley Road	Carter Valley,	Church Hill	4.00	30	16	ASP	20	2	
			Comment	Deede	d : Jan.	06,196	4			
Morresetts Chapel Road	Mt. Zion Road	Lee Valley Rd.	St Clair	1.70	30	16	PVD	20	2	
			Comment	Deed:	Janua	iry 12, 1	962			
Morrison Cemetery Road	347 State Route	Cemetery,	Beech Creek	0.25	0	14	PVD	18	3	
Morrison Road	County Line Road	Dead End,	Mooresburg	0.20	30	14	PVD	18	3	
Morrison Road	Hwy 347 State Route	Dead End,	Beech Creek	0.70	30	14	PVD	18	3	
			Comment	Deed:	Decem	nber 5, 1	969			
Mount Pleasant Road	Carter Valley Road	Stanley Valley,	Church Hill	1.40	50	18	ASP	22	2	
			Comment	Deede	d : Sep	t. 27,198	38 2005	- <b>29</b> 163.00	)	
Mount Zion Church Road	Melinda Ferry Road	Mt. Zion	St. Clair	0.55	35	16	PVD	20	2	·
Mount Zion Road	113 State Route	Melinda Ferry R	oad, St Clair	2.45	0	18	PVD	20	2	
Mountain Cove Road	Slate Hill Road	Dead End,	Mooresburg	0.40	50	16	PVD	20	2	
			Comment	Deed:	Octob	per 10, 1	988			
Mountain Valley Road	Clinch Valley Road	Dead End,	Clinch	1.90	30	12	PVD	16	3	
Mountain View Road	Goshen Valley Road	Sullivan Co. Line	e Church	4.70	40	19	ASP	23	2	
		<del>-</del>	Comment	Deed:	Decem	nber 5, 1	969 20	04-182146	5.00	
Mountain View School Road	Mountain View Road	Grassy Creek,	Church Hill	1.75	0	14	PVD	18	3	
			Comment	Deed:	Decem	nber 5, 1	969			

Road	Beginning/Ending		Length (MI)	ROW	Surf Width	Surf Type	Roadbed	Class
owell Cemetery Road Goshen Valle	Dead End,	Church Hill	0.10	30	9	PVD	13	4
	•	Comment	Deed	May 1	5, 1963			
owl Road War Valley R	Longs Bend	f Surgoinsville	0.70	30	14	PVD	14	3
		Comment	Deed:	Octob	er 09, 1	984		
t Mitchell Road Cold Comfort	pad Dead End,	Mt. Carmel	0.20	0	16	ASP	20	2
t. Zion Road Stanley Valle	oad Carters Val	ley, Church Hill	2.90	50	18	ASP	22	2
ullberry Branch Road Launter Road	Dead End,	Bulls Gap	0.10	0	12	PVD	16	3
urphy Acres (Jeri) Big Hill Road	Dead End	Mooresburg	0.30	0	20	ASP	24	1
urphy Drive Ely Road	Dead End,	St. Clair	0.50	0	20	ASP	24	1
urphy Road Mooresburg	ings Dead End	Mooresburg	0.20	50	14	GRV	18	3
		Comment	Deed:	Janua	ary 16, 1	990		
urrell Carter Road Caney Valley	op Dead End,	Surgoinsvillel	0.40	0	12	PVD	16	3
yers Subdivision Old Hwy 11 V	Dead End,	Lakeview	0.30	0	16	ASP	20	2

Road	Ве	ginning/Ending	Length (MI)	ROW	Surf Width	Surf Type	Roadbed	Class
New Canton Road	Hwy 11 W State Route	Old Union Road, Church I	iII 0.80	50	18	ASP	22	2
		Commer	t Deed	Dece	ember 5,	1969		
New Life Road	Hwy 66 State Route	Heck Branch Rd. Rogersvi	le 1.90	50	16	ASP	20	2
		Commer	t Deed	July 1	8, 1986			
New Salem Road	Caney Creek Road	Sandy Valley Rd. Rogersville	2.00	50	16	PVD	20	2
		Commer	t Deed	Dec	cember 0	5, 1969	)	
Newt Long Road	Lawson Road	H.E. Goan Road, Bulls Gap	0.10	0	12	PVD	18	3
Nikki Circle	McArthur Lane	Dead End, Mt. Carmel	0.20	0	24	ASP	28	1
Ninny Ridge Road	Lee Valley Road	Grassy Valley Rd. St Clair	1.20	50	18	ASP	20	2
		Commer	t Deed	July	08, 1986	6		
North Charles Street	Off 11 W Bypass	Dead End, Rogersville	0.10	0	22	PVD	26	1
North Fork Branch Road	Hwy 66 State Route	Old Hwy 66, Persia	1.10	0	14	PVD	18	3
North Johnson Road	Hwy 70 State Route	Dead End, Rogersville	0.30	0	16	ASP	20	2
		Commer	t 8-07-	2009 Re	esurface	d Appro	ximately	\$9356.21
North Old Union Road	Old Union Road	Carter Valley, Church Hi	1.20	0	14	PVD	18	3
North Ridge Drive	Off Hawkins Road	Dead End, Bulls Gap	0.20	50	20	ASP	24	1
		Commer		June	e 29, 199	99		
North Shepherd Dr.	Pleasant Hill Road	Hwy 66, Bulls Gap	1.10	0	17	ASP	21	2
North Sulphur Springs Road	Sulphur Spring Road	Hwy 94, Rogersville	0.30	0	14	PVD	18	3
North Thurman Road	11 W	Dead End, Surgoinsville	0.50	0	14	PVD	18	3
North Zion Hill Road	Surgoinsville City	Carter Valley, Surgoinsvil	e 0.60	0	14	PVD	18	3

Road	Begin	ning/Ending		Length (MI)	ROW	Surf Width	Surf Type	Roadbed	Class	
0										
ak Grove Road	Petersburg Road	Guntown Road,	Rogersville	1.10	0	18	ASP	22	2	
ak Trail Road	Holston View Drive	Back to Same,	Rogersville	0.20	0	18	ASP	22	2	
kalona Road	Stanley Valley Road	Carter Valley,	Church Hill	3.90	30	20	ASP	24	1	
			Comment	Deed:	Decer	nber 05,	1969,			
eld 11 W	4 - Lane	Back to Same, Mooresburg		2.20	0	23	PVD	<b>2</b> 7	1	
			Comment	Paved	8/03/20	009 \$50,	747.43			
old 11 W Road	East Main Street City Limits	4-Lane Roge	rsville	1.10	50	22	ASP	26	1	
			Comment	Given	by Stat	e of Tn. I	Resurfa	ced-\$63,8	399.15	
Did 11 W Road	11 W Past Martin Lane	11 W Moore	sburg	1.60	50	22	ASP	26	1	
			Comment	Given	to Co. t	y State	of Tn. 2	2002- 6862	21.00	
Old Brown Mt. School Rd	Brown Mt. Road	Greene Co. Lne, Creek	Beech	0.70	0	14	PVD	18	3	
Did Carters Valley Road	Carters Valley Road	Dead End, Surgior	nsville	0.20	0	18	PVD	22	2	
old Country Road	New Canton Road	Dead End, Chi	urch Hill	0.25	0	14	PVD	18	3	
OLD CUPP HOLLOW RD BRIDGE	OLD HIGHWAY 70	DEAD END			50'	36	PVD	-		
			Comment			HES ME TURAL G		L BRIDGE C	E DONA	TED BY
Dld Hwy	11 W to 11 W	Log House, Roge	rsville	0.50	0	20	ASP	24	1	
Old Hwy 113	Hagan Reynolds Road	Hwy 113, Pe	ersia Comment	0.08 Given	50 to Cour	22 nty by Sta	ASP ate of T	24 n.	1	,
Old Hwy 113	New 113	Hwy 66 South, Pe	rsia	0.40	50	20	ASP	24	1	
			Comment	Given	to Cour	ity by Sta	ate of T	'n.		
Old Hwy 66	66 South	Back to Same,	Persia	0.40	50	20	ASP	24	1	
			Comment	Given	to Cour	nty by Sta	ate of T	n.		
Old Hwy 66	Intersection Hwy 70	Old Persia to 66,	Persia	4.10	50	20	ASP	24	1	
			Comment	Deed:	Octob	per 03, 1	979			

Road		Beginning/Ending		Length (MI)	ROW	Surf Width	Surf Type	Roadbed	Class	
	Hwy 66 South	New 70	Persia	4.80	30	22	ASP	26	1	
2.d 1 my 7 0	,, cc cca		Comment	Deed:				76092.00		
Old Hwy Road	Hwy 66 South	Back to Same,	Buils Gap	0.60		12	ASP	16	3	
Old Lee Valley Road	Hwy 70 SR	Hancock Line,	Clinch	5.60	0	14	PVD	18	3	
Old Mill Road	Hwy 70 North	Caney Creek R Rogersville	d.,	2.20	50	14	PVD	18	3	
		. togototiiid	Comment	Re-Pa	ved \$7	3,834.14	<b>,</b>			
Old Persia Road	Hwy 70 SR	Old Hwy 70,	Persia	1.00	50	22	ASP	26	1	
			Comment	April 1	988 Wa	as Hwy 7	70 origir	nally 2004	-34968.00	כ
Old Piney Lane	Cold Springs Road	Dead End	Surgoinsville	0.20	0	10	PVD	14	4	
Old Stage Road	South Main	11 E.	Bulls Gap	0.70	0	12	ASP	16	3	
Old Stage Road	Burem Road	Old 11 W	Surgoinsville	3.80	0	18	ASP	22	2	
Old Union Road	Church Hill City Limits	Elm Spring Rd.	Church Hill	2.30	50	18	ASP	22	2	
			Comment	Deed:	Dece	mber 5,	1969,			
Oppossum Hollow Road	Hwy 347 State Route	Honeycutt Road	d, Rogersville	1.70	50	14	PVD	18	3	
			Comment	Deed:	Augus	st 24, 19	70,			
Orrick Road	Adams Lane	Dead End,	Mooresburg	0.10	30	12	PVD	16	3	
		·	Comment	Deed:	July 5	, 1969,				
Over Hitl Dr.	Melinda Ferry Road	Dead End,	Rogersville	0.20	50	16	PVD	20	2	
			Comment	Deed:	May 5	, 1997,				
Owens Lane	New 11 W State Route	Dead End,	Mooresburg	0.40	0	18	PVD	22	3	
Owens Road	Tunnell Hills	Dead End,	Rogersville	0.50	0	14	PVD	18	2	

Road	Be	ginning/Ending		Length (MI)	ROW	Surf Width	Surf Type	Roadbed	Class	
P		·····								
Palmer Road	Bacon Road	Dead End	Rogersville	0.10	0	12	PVD	16	3	
Par 3 Circle	Birdie Lane	Dead End,	Rogersville	0.20	0	18	ASP	22	2	
Par 5 Circle	Birdie Drive Road	Dead End,	Rogersville	0.10	0	15	ASP	19	3	,
Park Lane	Clover Circle	Dead End,	Mooresburg	0.10	0	12	PVD	16	3	
Parker Road	Center Pumpkin Valley	Dead End,	Clinch	0.30	0	12	PVD	16	3	
Pat Gillian Road	Henard Road	Dead End, Ro	gersville	0.10		12	PVD	16		
Patterson Road	River Road	Dead End,	Church Hill	0.15	0	12	PVD	16	3	
Pattonsville Road	Tipton Lane	Dead End,	Church Hill Comment	0.20 Deed:	30 12-05	10 5-1969,	ASP	14	4	
Payne Ridge Road	Carter Valley Road	Okalona Rd.,	Church Hill Comment	2.10 Augus	0 t 31, 20	21 009- ReF	ASP Paved \$	25 146,421.5	1 7	
Pearson Road	Clinch Valley Road	Dead End,	Clinch Comment	0.55 Deed:	0 10-1	12 10-1997,	PVD	16	3	
Peavler Road	Big Springs Road	Dead End,	Rogersville	0.20	0	12	PVD	16	3	
Pebble Lane	Flora Ferry Road	Dead End	Rogersville Comment	0.30 Deed:	50 Apı	12 il 28, 19	PVD 97,	16	3	
Perry Smith Lane	Hwy 70 North	Dead End,	Rogersville	0.50	0	16	PVD	20	2	
Persia Cemetery Lane	Persia Cemetery	Back to Same,	Persia	0.30		12	PVD	16		
Persia Cemetery Road	Fork Branch Road	Dead End,	Persia	0.40	0	12	PVD	16	3	
Persia Estate	Old Persia Road	Dead End,	Persia	0.20	0	20	ASP	24	1	
Persia Lane	Persia Est.	Dead End, Pe	rsia	0.10		20	PVD	24		
Petersburg Road	Burem Road	McKinney Chap	pel, Rogersville	1.90	0	17	ASP	21	2	
Petty Lane	Off Hwy 31	Dead End,	Mooresburg	0.06	0	14	PVD	18	3	

Road	Beg	inning/Ending		Length (MI)	ROW	Surf Width	Surf Type	Roadbed	Class	
Phillips Town Road	Bulls Gap-St.Clair Road	Back to Same,	St. Clair	2.30	35	18	PVD	22	2	
			Comment	Deed:	March	22, 1966	3,			
Phipps Bend Road	11 W State Route	Dead End,	Surgoinsville	3.80	0	24	ASP	28	1	
			Comment	2004-2	62832	.00				
Phipps Road	Old 11 W	Dead End,	Surgoinsville	0.20	0	11	PVD	15	4	
Phipps Road	Guntown Road	Dead End,	Rogersville	0.20	0	12	PVD	16	3	
Pin Hook Road	Guntown Road	Petersburg Roa	id, Rogersville	1.20	40	16	PVD	20	2	
			Comment	Deed:	12-5-1	1969,				
Pine Crest Road	Carters Valley Road	Dead End,	Church Hill	0.20	0	22	ASP	24	1	
Pine Mountain Road	Elbow City	Poor Valley Roa	ad, Rogersville	1.70	0	16	PVD	20	2	
Piney Lane	Lane Road	Dead End,	Surgoinsville	0.70	0	16	PVD	20	2	
			Comment	Deed:	10-0	8-1996,				
Plantation Drive	Williams Road	Dead End	Surgoinsville	0.50	50	20	ASP	24	1	
			Comment	Deede	d : Apr	il 24,200	6			
Pleasant Hill Road	Bulls Gap-St. Clair Road	Hwy 66	Bulls Gap	2.80	0	18	ASP	22	2	
Pleasant View Road	Pleasant Hill Road	Dead End,	Bulls Gap	0.30	0	16	PVD	20	2	
Plum Grove Road	Caney Valley Loop	Virginia Line,	Rogersville	0.40	50	16	PVD	20	2	
			Comment	Deed:	9-01-	1967,				
Pond Road	Off 347	Dead End,	Rogersville	0.40	0	12	PVD	14	3	
Poor Valley Creek Road	Poor Valley Road	Hog Lot Road	Rogersville	1.00	50	14	PVD	18	3	
			Comment	Deede	d:May	07,1977				
Poor Valley Road	Hwy 70	Hwy 66,	Rogersville	7.40	50	20	ASP	24	1	
			Comment	Deed: Limit s			5-1564	32.00. 6-0	04-2008-S	speed
Poplar Drive	Morning Side Drive	Dead End	Persia	0.15	0	18	ASP	22	2	
Presley Cemetery Road	Left off Fishers Creek	Dead End, Surg	oinsville	0.30	0	12	PVD	16	3	

Road		Beginning/Ending		Length (MI)	ROW	Surf Width	Surf Type	Roadbed	Class	
Presley Drive	State Hwy # 94	Camelot Home	Pressmans	0.50	50	12	GRV	16		
Presley Lane	Off Willis Road	Dead End,	Surgoinsville	0.15	0	12	PVD	16	3	
Preston Lane	Hickory Cove Road	Dead End,	Rogersville Comment	0.10 Deed:	50 <b>4-27-1</b>	14 999	PVD	18	3	
Price Hollow Road	Cloud Creek Road	Dead End,	Lakeview	0.25	30	12	PVD	16	3	
Price Lane	Laurel Branch Road	Dead End,	Rogersville Comment	0.20 Deed:	30 12-0	12 5-1969,	PVD	16	3	
Price Road	Hwy 66 North	Poor Valley Roa	d, Rogersville Comment	1.00 Deed:	0 3-20-	18 1974,	PVD	22	2	
Price Road	George Allen Road	Hickory Cove,	Rogersville Comment	1.10 APPR	0 DVAL	16	PVD	20	2	
Prices Grove Road	113 State Route	Melinda Ferry Ro	d. <i>Comment</i>	3.30 Deed :	50 12-05-	18 1969. 25	ASP MPH C	22 C.CT.5-21	2 -07	
Prices Height Road	11 W State Route	Dead End,	Rogersville Comment	0.30 Re-Pa	0 ved Ma	16 y 2009-5	ASP \$12868.	20 79	2	
Prices Road	Clinch Valley Road	Dead End,	Clinch	0.20	0	12	PVD	16	3	
Proffitt Ridge Road	J.V. Circle	Back to Same,	Mooresburg  Comment	1.70 Deede	50 d : Apri	18 il 02,199	ASP 1 2005	22 51568.00	2	
Purkey Lane	County Line Road	Dead End,	Mooresburg	0.20	0	12	PVD	16	3	
Pyne Drive	Old 11 W	Choptack Road,	Lakeview	0.30	0	13	PVD	17	3	
Pyne Hills Road	Old 11 W	Grigsby Road	Lakeview	0.40	0	16	PVD	20	2	
Pyne Lane	Old 11 W	Dead End,	Lakeview	0.30	0	14	PVD	18	3	

Road		Beginning/Ending	Length (Mi)	ROW Sur Wid		Roadbed	Class
Q	· · · · · · ·		•	• •			
Quarry Road	Lakemont Drive	Dead End at Lake Lakeview	0.20	0 10	PVD	14	3
Quarryville Cemetery Road	Hwy 11 W	Dead End, Lakeview	0.10	0 18	PVD	22	2

Road		Beginning/Ending		Length (MI)	ROW	Surf Width	Surf Type	Roadbed	Class	
<b>R</b>										
Race Track Road	Marble Hall Road	Dead End,	Rogersville	1.20	0	16	PVD	20	2	
Ragle Street	Lewis Lane	Dead End	Mt. Carmel Comment	0.20 Deed:	30 6-30-1	12 989	PVD	16	3	
Rain Tree Road	Old 11 W	Back to Same	Mooresburg	0.10	0	14	PVD	18	3	
Ramey Town Road	Big Elm Road	Dead End,	Mt. Carmel	0.60	0	14	PVD	18	3	
Randie Street	James Road	Dead End,	Rogersville Comment	0.10 Resurf	0 aced A	14 August 2	ASP 009-\$9	18 356.21	3	
Red Bud Lane	Petersburg Road	Dead End,	Rogersville	0.10	0	20	ASP	24	1	
Red Hill Road	Longs Bend Road	Skelton Road,	Surgoinsville Comment	1.10 Deed:	50 12-0	16 5-1969,	PVD	20	2	
Reed Hollow Road	Clouds Creek Road	Dead End,	Lakeview Comment	0.20 Deed:	50 8-29	14 1-1995,	PVD	18	3	
Reed Road	Okalona Road	Dead End,	Church Hill Comment	0.30 April 1	0 988	11	PVD	15	4	
Reese Light Road	Off 347	Dead End,	Beech Creek	0.40	0	12	PVD	16	3	
Reeves Road	Bear Hollow Road	Dead End,	Rogersville	0.40	0	12	PVD	16	3	
Regel Circle	Alexander Crossing Dr.	Dead End Church Hill		0.10	50	20	PVD	24	1	
Repass Road	County Line Road	Dead End,	Mooresburg	0.25	0	12	PVD	16	3	
Resseor Hollow Road	North Central	Dead End,	Church Hill	0.80	0	16	PVD	20	2	
Ressie Street	Hileman Drive	Brooks Road,	Mooresburg	0.10	0	16	PVD	20	2	
Reynolds Hills	Hwy 70	Dead End,	Persia	0.40	0	20	ASP	24	1	
Rhea Circle	Church Lane	Dead - End	Mooresburg  Comment	0.10 Accept	50 ted By	20 County (	ASP Ct. July	24 23rd,2007	1	

Road	Beginn	ing/Ending		Length (Mi)	ROW	Surf Width	Surf Type	Roadbed	Class	
Richards Road	Midway Church Road	Dead End,	Mooresburg	0.50	0	12	PVD	16	3	
Richards Road	Old Stage Road	Dead End,	Surgoinsville	1.70	0	16	PVD	20	2	
Richardson Creek	Hwy 66	Hwy 66 North,	Clinch	0.20	0	11	PVD	15	4	
Ridge Haven Road	AFG Road	Dead End,	Church Hill	1.40	0	16	PVD	20	2	
Ridge Road	East Pumpkin Valley Road	Dead End,	Edison	0.90	0	14	PVD	18	3	
Ridge Road	66 South	Walker Church	St. Clair Comment	1.90 Deed:	40 12-05	16 5-1969,	PVD	20	2	
Ridgemont Road	Carter Valley Road	Dead End,	Church Hill Comment	0.35 Re-Pa	0 ve \$26,	21 <b>4</b> 85.77	ASP	25	1	
Rimer Road	Long Bend Road	Caldwell Road,	Surgoinsville	0.90	0	14	PVD	18	3	
Ripley Lane	Ross Campground	Tranbarger Rd.	Mt. Carmel	0.50	0	16	ASP	20	2	
Ripley Street	Lewis Lane	Lewis Lane,	Mt. Carmel	0.30	0	15	PVD	19	3	
River Road	Surgoinsville City	Dead End,	Surgoinsville	0.20	0	12	ASP	16	3	
River Road	Last Road Carter Valley Road	Dead End,	Church Hill	0.40	0	14	PVD	18	3	
River Road	Carter Valley Road	Virginia Line		0.60	0	24	PVD	28	0	
River Road	Goshen Valley Road	Mt. View Road Valley	Goshen	2.40	0	20	PVD	24	1	
River Shadow Road	Horseshoe Bend Road	Dead End	St. Clair Comment	0.45 Deed:	50 1-12-	20 1999,	ASP	24	1	
Riverchase Drive	Carters Valley Rd (346)	Dead End		0.30	50	20	PVD	24	1	
Rivergate Manor	Melinda Ferry Road	Back to Same,	Rogersville	0.50	0	23	ASP	27	1	
Riverview Road	McKinney Chapel	Dead End,	Rogersville	0.20	0	19	ASP	23	2	
Roberts Road	North Fork Branch Road	Dead End	Bulls Gap	0.30	0	12	PVD	16	3	
Robertson Creek Road	Bulls Gap - St. Clair Road	Clemons Road	St. Clair	1.80	0	20	PVD	24	1	

Road	Be	ginning/Ending		Length (MI)	ROW	Surf Width	Surf Type	Roadbed	Class
Robertson Road	Goshen Valley Road	Dead End	Church Hill	0.40	0	12	PVD	16	3
Rocky Hill Lane	Kingsport City Limits	Lewis Lane	Mt. Carmel	0.30	30	16	ASP	20	2
Rocky Hill Road	Hwy 113	Harris Town Rd.	St. Clair	0.80	50	16	PVD	20	2
Rocky Hollow Road	Honeycutt Road	Skelton Road,	Surgoinsville	2.90	0	14	PVD	18	3
Rocky Top Lane	Christian Bend Road	Dead End,	McPheeter	0.10	0	12	PVD	16	3
Rogers Cemetery Road	Hwy 70	Dead End,	Rogersville Comment	0.20 Deede	30 d : 09-0	12 )4-1979	PVD	16	3
Rogers Road	Hwy 70 North	Dead End,	Rogersville	1.70	0	16	PVD	20	2
Rolling Hills Drive	Carters Valley Road	Carters Valley Ro	oad	0.64	50	20	ASP	24	1
•			Comment	Approv	ved Apr	il 24th,2	006 Co.	Ct.	
Ronald Road	Caney Valley Loop	Dead End,	Church Hill	0.40	0	12	PVD	16	3
Rong Road	66 South	Dead End,	Bulls Gap	0.20	0	14	PVD	18	3
Rose Lane	Carter Valley Road	Dead End,	Church Hill Comment	0.30 Deed:	50 10-1	14 8-1977,	ASP	18	3
Rosh Road	Fishers Creek Road		lum Well	0.75	50	12	GRV	14	4
			Comment	Approv	ed by (	County (	Comissio	on June:	27, 2005
Ross Campground Road	Tranbarger Road	Dead End,	Mt. Carmel	0.90	0	16	ASP	20	2
Ross Circle	11 W S-R	11 W S-R	Rogersville	0.50	0	16	ASP	20	2
Ross Lovin Road	Midway Church Road	Dead End,	Mooresburg Comment	0.30 Deede	40 d : Jan	14 . 10-196	PVD 8	18	3
Ross Towne Road	Tranbarger Road	Back to Same,	Mt. Carmel	0.30	0	14	ASP	18	3
Rough House Hollow	Clifford Price Road	Dead End,	Lakeview	0.70	0	13	PVD	17	3
Ruritan Park Road	Surgoinsville Main St.	Dead End,	Surgoinsville	0.50	0	12	PVD	16	3
Ruritan Road	11 W to Dead End	County Line,	Mooresburg	0.10	50	14	PVD	18	3

Road	Ве	ginning/Ending		Length (MI)	ROW	Surf Width	Surf Type	Roadbed	Class
Ruritan Road	Moreland Dr.	Grainger Line, M	ooresburg	0.20	0	22	PVD	26	3
Rush Road	Berry Road	Dead End,	Rogersville Comment	0.40 Deed:	30 12-0	14 5-1969,	PVD	18	3
Russell Circle	Jackson Street	Dead End,	Rogersville	0.10	0	14	PVD	18	3
Russell Road	Tunnell Hill Road	Dead End,	Rogersville	0.30	50	12	PVD	16	3
Russell Road	113 Hwy State Route	Dead End,	St. Clair Comment	0.80 Deed:	0 3-26-19	14 186,	PVD	18	3

Road	Begi	nning/Ending		Length (MI)	ROW	Surf Width	Surf Type	Roadbed	Class	
<b>S</b>										
Sally Young Road-Bridge Only	Surgoinsville Road	Dead End,	Surgoinsville	0.40	0	12	PVD	16	3	
Sam Long Road	Cantrell Road	Dead End,	St. Clair Comment	0.20 Deede	30 d : 10-2	12 20-1963	PVD	16	3	
Sanders Road	Old Hwy 70	Dead End	Persia	0.20	0	12	PVD	16	3	
Sandidge Hollow Road	Old 11 W	346 to Dead End Surgoinsville		0.50	0	8	PVD	12	4	
Sandy Lane Ave.	Woodland Est	Dead End.	Persia	0.40	0	14	PVD	18	3	
Sandy Road	Mountain View Road	Dead End	Church Hill	0.10	0	12	PVD	16	3	
Sandy Valley Road	Hwy 66 State Route	New Salem,	Rogersville Comment	4.00 Deed:	50 07-0	16 08-1986,	PVD	20	2	
Santa-Fe-Street	Kinkead - Big Oak	Dead End,	Comment	0.30 County	0 Mainta	24 ained Rd	ASP . 20MP	28 H Speed	1 limit.	
Sawyer Court	English Road	Deadend		0.07	50	22	ASP	24	1	
			Comment	On Oct	lober 2	7, 2008 (	County	Commiss	ion accept	ted
Scarbrough Lane	Landcastle Road	Dead End,	Church Hill Comment	0.10 Resurf	0 aced C	20 October 2	ASP 009-\$1	24 0,543.13.	1	
Schmied Road	Phipps Bend Road		goinsville Comment	0.01 County	50	24 01/28/20	ASP 002	28	1	
Scism Lane	Goshen Valley	Mountain View	Church Hill  Comment	0.75 Deede	30 d : 08-1	14 16-1962	ASP 2004-1	18 8476.00	3	
Scism Road	River Road	Dead End	Church Hill	0.30	0	12	PVD	16	3	•
Seal Town Road	Hey 66 North	Dead End,	Clinch Comment	0.10 Deed:	30 12-0	11 5-1969,	PVD	15	4	
Seals Road	Hickory Cove Road	Dead End,	Rogersville Comment	0.30 Deed:	50 02-1	16 7-1981,	PVD	20	2	
Seay Hollow Road	Speedwell Road	Dead End	Bulls Gap	1.40	0	16	PVD	20	2	

Road	Beg	inning/Ending		Length (MI)	ROW	Surf Width	Surf Type	Roadbed	Class	
Sensabough Hollow Road	Big Elm Road	Tranbarger Road Carmel	Mt.	2.10	50	17	ASP	21	2	
			Comment	Deed:	7-27-19	976				
Serenity Springs Road	Butchers Valley Road	Dead End.	Persia	0.20	50	16	PVD	20	2	
			Comment	Approv	rea by (	County (	Jommis	sion July	26,2004	
Shady Lane	Old Persia	Dead End,	Persia	0.35	0	20	ASP	24	1	
			Comment	April 19	988					
Shanks Gap Road	Stanley Valley Road	Carter Valley Surgoinsville		1.90	30	20	ASP	24	1	
			Comment	Deed:	06-23	-1953, 2	2004-58	770.00		
Shanks Lane	Hickory Cove Road	Dead End,	Rogersville	0.40	50	12	PVD	16	3	
	•		Comment	Deed:	4-28	-1998,				
Shanks Road	Stanley Valley Road	Dead End.	Surgoinsville	0.10	0	12	PVD	16	3	
Shelby Road	Hwy 11 W	Coward Road,	Mooresburg	0.30	0	14	ASP	18	3	
Shelton Lane	Looney's Gap Road	Dead End,	Surgoinsville	0.40	0	12	PVD	16	3	
Shepherd Cemetery Road	North Shepherd Drive	Dead End	Bulls Gap	0.10	0	12	PVD	16	3	
Shepherd Chapel Road	Marble Hall Road	Hwy 66	Rogersville Comment	2.40 Re-Pa	30 ved \$10	20 0375.75	ASP	24	1	
Shepherd Church Road	North Shepherd Dr.	Dead End,	Bulls Gap	2.20	0	15	PVD	19	3	
Shiloh Church Road	Clinch Valley Road	Byrd Creek Road	Clinch	1.10	0	14	PVD	18	3	
Shiloh School Road	Hickory Cove Road	Housewright Holle Rogersville	ow	0.30	0	12	PVD	16	3	
Shipley Road	Mt. Pleasant Road	Morning Star Roa Hill	d Church	1.00	50	16	ASP	20	2	
Shirley Drive	English	Deadend		0.44	50	22	ASP	24	1	
			Comment		er 27, 2 / Road.		inty Coi	mmission	approved a	s
Shoemaker Lane	East Carter Valley Road	Dead End	Church Hill	0.20	0	24	ASP	28	1	

Road	Beç	ginning/Ending		Length (MI)	ROW	Surf Width	Surf Type	Roadbed	Class	
Short Road	Old Mill Road	Dead End,	Rogersville	0.30	30	14	PVD	18	3	
			Comment	Deed:	5-18	-1962,				
Short Road	Slate Hill Road	Dead End,	Mooresburg	0.60	50	14	PVD	18	3	
			Comment	Deed:	6-30-1	972,				
Shortt Road	Clinch Valley Road	Dead End,	Clinch	0.40	0	12	PVD	16	3	
			Comment	Per De	anns S	utton, D0	JNOT	IVIOVV.		
Shortt Road	Seay Hollow Road	Beech Grove Ro	oad Bulls Gap	1.60	0	14	PVD	18	3	
Simmons Lane	Gray Road	Dead End,		0.10	50	16	PVD	20	2	
Simpson Loop Road	Hwy 347 State Route	Back to Same	Beech Creek	1.20	50	14	PVD	18	3	
Simpson Road	Ben Hill Road	Dead End,	Beech Creek	0.20	0	12	PVD	16	3	
Simpson Road	Goshen Valley Road	Smith Chapel,	Church Hill	0.80	0	12	PVD	16	3	
Sizemore Lane	Carter Valley Loop	Dead End,	Rogersville	0.30	0	22	ASP	26	1	
Skelton Lane	Christian Bend Road	Dead End,	Church Hill	0.20	0	14	PVD	18	3	
Skelton Road	Rocky Hollow Road	Longs Bend		1.00	0	8	PVD	12	4	
Sky View Drive	McKinney Chapel Road	Dead End,	Rogersville	0.50	0	22	ASP	26	1	
Slate Hill Road	11 W State Route	Grainger Co. Lir Mooresburg	ne	4.40	50	21	ASP	25	1	
			Comment	Deed:	12-05-	1969				
Slater Road	Webster Valley Road	Gate	Rogersville	0.15	30	12	PVD	16	3	
			Comment	Deed:	8-24	-1970,				
Smith Chapel Road	Goshen Valley Road	Ensor Hollow,	Church Hill	1.00	50	18	PVD	22	2	•
			Comment	Deed:	8-7-	1971,				
Smith Hollow Lane	Christian Bend	Dead End,	Surgoinsville	0.20	50	12	PVD	16	3	
			Comment	Deede	d ; 4-2	7-1979				
Smith Hollow Road	Creek Road	Goshen Valley	Church Hill	0.90	50	17	ASP	21	2	
			Comment	Deed:	4-27	-1979,				

Road	_	inning/Ending		Length (MI)	ROW	Surf Width	Surf Type	Roadbed	Class	
Smith Lane	Goshen Valley Road	Dead End,	Church Hill	0.45	0	12	PVD	16	3	
Smith Road	Slate Hill Road	Dead End,	Mooresburg	0.10	0	12	ASP	16	3	
Smith Road	Wolfe Branch Road	Dead End,	Bulls Gap Comment	0.10 Deede	50 d : May	12 20,197	PVD 4	16	3	
Smyrna Road	Old Hwy 11 W	Behind Dot and Church Hill	Rick's ,	0.40	50	16	ASP	20	2	
			Comment	Deede	d : Mar	ch 05,19	966			
Snapp Road	Bulls Gap- St. Clair Road	Dead End	Bulls Gap Comment	0.30 Deed:	0 12-0	12 5-1969,	ASP	16	3	
Snapp Road	Goshen Valley Road	Christian Bend	Church Hill Comment	0.40 Deed:	30 12-0	15 5-1969,	PVD	19	3	
Snowflake Road East	Caney Valley Loop	Dead End, Sur	goinsville <i>Comment</i>	1.90 Deed:	50 10-2	14 6-1990,	PVD	18	3	
Snowflake Road West	Frost Road	Dead End,	Rogersville Comment	0.90 Deed:	50 10-2	14 6-1990,	PVD	18	3	
South Bear Hollow	3 - Way Stop Sign	Old Stage Road	l Rogersville	1.00	0	18	ASP	22	2	•
South Fork Branch	Hwy 66 State Route	Berry Road,	Bulls Gap	1.20	0	17	PVD	21	2	
South Holston Dr.	Ramey Town Road	Top of Hill	Mt. Carmel	0.25	0	14	PVD	18	3	
South Holston Lane	South Holston Dr	Back to Same,	Mt. Carmel	0.20	0	14	PVD	18	3	
South Johnson Road	70 North	Top of Hill	Rogersville Comment	0.30 Resurf	0 aced A	16 .ugust 20	ASP 009- <b>\$</b> 9	20 356.21	2	
Spears Road	Webster Valley Road	Dead End,	Rogersville	0.25	50	14	PVD	18	3	
Speedwell Lane	Speedwell Road	Dead End	Comment	1.20 Deed:	30 12-05	16 -1995,	PVD	20	2	
Speedwell Road	Hwy 66 State Route	Greene County Gap	Line, Bulls	3.30	50	20	ASP	24	1	
		Cap	Comment	Deede	d ; Aug	.24,197	0 2007-	109485.00	0	

Road	Beginning	g/Ending	<u> </u>	Length (MI)	ROW	Surf Width	Surf Type	Roadbed	Class
Spring Road	Moreland Est.	Clover Circle	Mooresburg	0.10	0	12	PVD	16	3
Spruce Pine Road	Hwy 31 State Route	Hwy 66 North	Mooresburg	6.70	50	18	ASP	22	2
Squirrel Hill Road	Old Persia Road	Dead End,	Persia	0.15	0	16	ASP	20	2
St. Clair Park Road	Melinda Ferry Road	Ely Road ,	St. Clair	0.20	0	14	PVD	18	3
Stanley Valley Road	11 W State Route	Virginia Line,	Surgoinsville Comment	16.10 Deede	50 d : Dec	21 . 05,1969	ASP 9 20	25 10- Resuri	1 faced
Stanton Street	Burlington Road	Dead End,	Comment	0.10 20 MPI	0 H Spee	22 d Limit C	ASP .Ct.11-	26 -26-2007-	1 Maintained Rd.
Stapleton Lane	Hwy 66 State Route	Dead End,	Rogersville Comment	0.40 Deede	30 d : Jan.	14 15,1975	PVD	18	3
Steele Road	McKinney Chapel Road	Dead End,	Rogersville	0.70	0	18	PVD	22	2
Stephen Drive	Hurd Road	Cooper Street,	Church Hill	0.20	0	18	ASP	22	2
Stewart Hills Road	Old Mill Road	Old Mill Road	Rogersville	0.90	0	24	ASP	28	1
Stinson Lane	Landcastle Road	Dead End,	Church Hill	0.10	0	20	ASP	24	1
Stock Creek Road	Cedar Valley Road	Dead End,	Rogersville	0.50	0	12	PVD	16	3
Stoney Point Road	Carter Valley Road	11 W ,	Surgoinsville Comment	1.70 Deed:	50 7-21-	21 1992,	ASP	25	1
Strahl Road	Kite Road	Old Hwy 70,	Persia	0.20	0	18	ASP	22	2
String Town Road	Center Pumpkin Valley Road	Copper Ridge,	Clinch	0.70	0	14	PVD	18	3
Stubblefield Road	State Hill Road	Dead End,	Mooresburg Comment	0.70 Deed:	50 8-29-1	14 995,	PVD	18	3
Stuffle Road	Dean Road	Dead End,	Mooresburg Comment	0.10 Deed:	30 12-05-	12 1969,	PVD	16	3
Sub Station Road	11 W State Route	Dead End,	Mooresburg	0.20	0	16	ASP	20	2

Road	В	eginning/Ending	Length (MI)	ROW	Surf Width	Surf Type	Roadbed	Class
Sulphur Springs Church Rd	Hwy 94	Dead End, Rogersville	0.30	0	12	GRV	16	3
Sulphur Springs Road	Hwy 94 State Route	Hwy 94 Rogersville Comment	2.30 Deed:	50 12-05	16 5-1969,	PVD	20	2
Summitt Hill Road	Hwy 66 State Route	Beech Grove Road, Bulls Gap Comment	1.65 Deed:	30 10-11	18 I-1961,	PVD	22	2
Sweet Creek Road	Clinch Valley Road	Hancock Co. Line, Clinch	2.90	0	14	PVD	18	3
Sycamore Drive	Circle Street	Dead End, Persia	0.13	0	18	ASP	22	2
Sycamore Lane	Hwy 70 North	Dead End, Rogersville	0.90	0	14	PVD	18	3
Sycamore Street	Hill Top Loop	Dead End, Persia	0.10	0	18	ASP	22	2

Road	Beg	inning/Ending		Length (MI)	ROW	Surf Width	Surf Type	Roadbed	Class	
T										
T.V.A. Pond Road	Old Hwy 70	Dead End,	Persia	0.60	0	14	PVD	18	3	-
Tally Road	Grassy Valley Road	Dead End,	St. Clair	0.50	0	14	PVD	18	3	
Tarpine Valley Road	Hwy 347 State Route	Hwy 70 State R Rogersville	Route	4.70	50	18	ASP	22	2	
		-	Comment	Deed:	12-05	-1969 R	Resurfac	ed 2007		
Tater Hill Road	11 W South	Dead End, Mo	poresburg	0.30	0	14	PVD	18	3	
Taylor Lane	Thorps Chapel Road	Dead End,	St. Clair	0.50	30	14	PVD	18	3	
Technology Drive	Phipps Bend Road	Back to Same Surgoinsville		0.06	50	20	PVD	24	1	
		oa.gomormo	Comment	Deed:	12-02-	1997,				
Temple Road	Old Hwy 70	Dead End,	Persia	0.20	0	12	PVD	16	3	
Thacker Lane	Caney Valley Loop Road	Dead End, Sur	rgoinsville	0.10	0	12	PVD	16	3	
Thacker Lane	Off Hwy 70	Dead End,	Rogersville	0.15	0	20	ASP	24	1	
Thomas Road	Camelot Road	Back to Same,	<del>-</del>	0.80	30	16	PVD	20	1	
			Comment	Deed:	6-25-	1964,				
Thompson Road	Hwy 113 State Route	Grassy Valley,	St. Clair	0.90	50	20	ASP	24	1	
			Comment	Deed:	12-05-	1969,	-			
Thorps Chapel Road	Hwy 66 South	Heck Town,	Rogersville Comment	3.80 Deede	50 d : May	22 05,1969	ASP 9	24	1	
Thurman Lane	Shanks Gap Road	Carter Valley	Surgoinsville	0.80	0	18	PVD	22	2	
Thurman Road	11 W State Route	11 W, Surgo	insville	0.55	0	16	PVD	20	2	
Thomas Nodo	The state had a	1. 11, 50,90	Comment		-					took it over.
Timber Lake Drive	Hwy 11 W North	Dead End,	Rogersville	0.50	50	19	ASP	23	2	
Timber Lake Bive	They is the total	Dodd Ella,	Comment			02,1982		23	2	
Timber Ridge Road	Hwy 70 State Route	Dead End,	Persia	0.40	0	20	PVD	24	1	
Tipton Lane	Carter Valley Road	Zion Road,	Church Hill	1.85	50	18	ASP	22	2	

Road	Be	ginning/Ending	Lengti (Mi)	ROW	Surf Width	Surf Type	Roadbed	Class	
Tipton Road	Van Hill	Dead End, Beech Creek	0.70	0	24	PVD	28	1	
Topo Hill Drive	11 W State Route	Dead End, Rogersvill	0.20	0	20	ASP	24	2	
Tranbarger Road	Independence Ave	Big Elm Road Mt. Carmel	2.00	0	19	ASP	23	1	
Tranquility Court	Whispering Oaks	Dead End, Rogersville	0.16	0	20	ASP	24	2	
Trent Lane	Hwy 70 North	Dead End, Rogersville Comme	0.29 It Deed		12 :3-1997,	PVD	16	3	
Triangle Road	Ross Circle	Dead End, Rogersville	0.10	0	16	ASP	20	2	
Tucker Hill Road	Webb Road	Top Of Hill, Rogersville Comme	0.40 t Deed		14 8-1996	PVD	18	3	
Tucker Hill Road	66 North	Webb Road, Choptack	0.60	0	12	PVD	16	3	
Tuggle Hill Road	Guntowne Road	Broadway St. Rogersvill	e 0.80	0	17	ASP	21	2	
Tunnell Hill	347 State Route	Webster Valley Rogersville	3.40	30	18	ASP	22	2	
		Comme	t Deed	led : Dce	. 05,196	9 2005	-109357.0	10	
Tunneli Road	Beech Creek	Dead End, Beech Creek Comme	1.00 t Deed	) 50 led : Aug	10 J. 13,200	ASP 01	14	4	
Turkey Creek Road	Center Pumpkin Valley	Gravely Valley Clinch	1.10		14	PVD	18	3	

Road		Beginning/Ending	Lenç (M		Surf Width	Surf Type	Roadbed	Class	
U									
Union Court	Burlington Road	Dead End,	0.	10 0	22	ASP	26	1	
		Comme	t 20N	1PH Spe	ed Limit 1	1-26-20	007 C.CT.		
Union Hollow Road	Carters Valley Road	Old Union, Church Hill	1.	02 0	18	ASP	22	2	

Road	В	eginning/Ending		Length (MI)	ROW	Surf Width	Surf Type	Roadbed	Class	
V										
V.F.W. Road	Hwy 11 E State Route	Whitehorn,	Bulls Gap	1.40	0	18	PVD	22	2	
V.H. Berry Road	Ridge Road	Dead End,	St. Clair	0.20	0	12	PVD	16	2	
Valley Drive	Bechnut Hill	Dead End,	Church Hill	0.50	0	12	ASP	16	3	
Valley View Drive	Hwy 70 North	Dead End,	Rogersville Comment		0 aced A	16 ugust 20	ASP 009- <b>\$</b> 9:	20 356.21.	2	
Van Hill Estates Road	Morrisetts Chapel Road		Comment	0.70	50	24 nber 20	PVD	28	1	
Van Hill Road	Hwy 347 State Route	Greene County Creek	Line Beech	1.80	40	22	PVD	26	1	
			Comment	Resurf	aced M	lay 2009	- \$224	,711.52		
Vaughn Cemetery	Gravely Valley Road	Dead End,	Clinch Comment	0.20 Deed:	30 12-05	12 5-1969,	PVD	16	3	
Vaughn Lane	Carter Valley Road	Dead End,	Church Hill	0.10	30	12	PVD	16	3	
Vaughn Road	Hickory Cove Road	Dead End,	Rogersville	0.20	0	12	PVD	16	3	
Vickars Chapel Church Road	Big Oak Road	Virginia Line,	Church Hill	0.25	0	18	ASP	25	2	

Road	Beg	inning/Ending	Length (MI)	ROW	Surf Width	Surf Type	Roadbed	Class
<b>w</b>								
V. Ellis Lane	Hammond Ave.	City Limits Mt. Carmel	0.20	0	18	ASP	22	2
W.E. Price Lane	Hwy 66 North	Dead End, Rogersville	0.50	0	12	PVD	14	3
W.M. Short Road	Miller Bluff Road	Dead End, Surgoinsville	0.25	0	11	PVD	15	3
Vabash Ave.	Sante Fe. Street	Dead End, Mt. Carmel	0.50	0	22	ASP	26	1
Walker Cemetery Road	Walker Church Road	Dead End	0.30	0	12	PVD	14	0
Walker Church Road	113 State Route	Pleasant Hill Road St. Clai	r 4.10	0	21	ASP	25	1
Walker Lane	Ninny Ridge Road	Dead End, St. Clair	0.50	0	14	PVD	18	3
Walker Road	Summitt Hill Road	Dead End, Bulls Gap	0.40	0	12	PVD	16	3
Wallace Road	Kite Road	Dead End Persia	0.10	30	20	PVD	18	2
Wallen Town Road	Carter Valley Road	Dead End, Church Hi Comme		30 1-14-	16 1963,	PVD	20	2
Walnut Drive	Hwy 66 North	Dead End, Rogersville Comme		50 10-18	16 -1977,	PVD	20	2
Walnut Grove Drive	Carter Valley Road	Walnut Tree Dr. Church Hi	II 0.60	0	21	PVD	25	1
Walnut Place	Walnut Tree Drive	Dead End, Church Hill	0.10	0	26	PVD	30	1
Walnut Tree Drive	Walnut Grove	Carter Valley Rd. Church I	lill 0.40	0	26	PVD	30	1
Walt Parker Road	Byrd Creek Road	Dead End, Clinch	0.70	0	12	PVD	16	3
Walter Drive	Hwy 113	Back to 113 , St. Clair	0.50	0	23	GRV	27	1
War Creek Road	Old Lee Valley Road	Hancock Co. Line	4.90	50	14	PVD	18	3
		Clinch <i>Comme</i>	nt Deed:	7-23-	1997,			

Road	Ве	eginning/Ending		Length (MI)	ROW	Surf Width	Surf Type	Roadbed	Class	
War Valley Road	Burem Road	Goshen Valley Ro Surgoinsville	ad,	7.80	50	16	PVD	20	2	
			Comment	Deed:	8-14-1	970,				
Ward Road	Goshen Valley Road	Ed Mowell Road	Church Hill	0.10	0	12	PVD	16	3	
Ward Road	Guthrie Gap	Dead End,	Bulls Gap	0.30	30	14	PVD	18	3	
			Comment	Deed:	1-29-	1963,				
Watersplitter Road	Caney Valley Road	Gate at Mailbox,	Church Hill	0.10	30	12	GRV	16	3	
Watson Drive	Watson Drive	Dead End,	Rogersville	0.10	0	10	GRV	14	3	
Watson Road	Burem Road	Dead End, Ro	gersville	0.15	0	14	ASP	18	4	
Watterson Gap Road	Stanley Valley Road	Carter Valley Surgoinsville		2.00	30	17	ASP	21	2	
		ouigoouiio	Comment	Deed:	12-05	-1969,				
Waycross Road	Carters Valley Road	Railroad Underpas	ss, Church Hill	0.30	40	15	PVD	19	3	
Waymon Fields Road	Stanley Valley Road	Dead End,	Surgoinsville	0.30	30	13	PVD	17	3	
			Comment	Deed:	12-05	-1969,				
Wayne Monroe Road	Waterson Gap Road	Dead End,	Surgoinsville	0.30	30	16	PVD	20	2	
			Comment	Deed:	11-20	-1963,				
Wayne Road	Old Hwy 70	Dead End,	Persia	0.10	0	12	PVD	16	3	
Webb Road	New Salem Road	Hwy 66,	Rogersville	1.80	0	16	ASP	20	2	····
Webster Hollow Road	Rocky Hollow Road	Dead End,	Surgoinsville	0.40	0	11	PVD	15	4	
Webster Valley Road	Old Hwy 70	Hwy 347	Rogersville	5.30	0	21	ASP	24	1	
			Comment	Deed:	10 -1	0-1972,				
Wedgewood Drive	Campbell Heights Sub.	Dead End,	Rogersville	0.20	0	22	ASP	26	1	
Weems Road	Butcher Valley Road	Dead End,	Rogersville	0.20		14	PVD	18	3	
			Comment	Deede	d : 10-l	07-1994				
Wellington Street	Landcastle Sub	Dead End,	Church Hill	0.15		20	ASP	24	1	
			Comment	Resur	faced C	ctober 2	009-\$1	0,843.12.		

Road		Beginning/Ending			ROW	Surf Width	Surf Type	Roadbed	Class	
est Bear Hollow Road	· Burem Road	Old Stage Road,	Rogersville	2.70	0	18	ASP	22	2	
est Caney Creek Road	Shepherd Chapel Road	Back to Same,	Rogersville	1.50	0	17	ASP	21	2	
est Drive	Hwy 11W (John Parrotts)	Back to Same,	Rogersville	0.20	0	16	ASP	20	2	
/est Lake Est.	Hwy 11 W State Route	Dead End,	Lakeview	0.20	0	20	ASP	24	1	
/est War Creek	Hwy 66 North	Hancock Line,	Clinch	0.60	0	14	PVD	18	3	
/estern Heights	Brown Dr.	Dead End,	Rogersville	0.10	0	20	ASP	24	1	
hispering Oaks Road	11 W State Route	Dead End,	Surgoinsville	0.40	0	23	ASP	27	1	
/hitaker Road	113 State Route	Dead End,	St. Clair	0.70	0	14	PVD	18	3	
/hitehorn Church Road	North Shepherd Dr.	Dead End,	Bulls Gap	0.10	0	14	PVD	18	3	
/hitehorn Road	Guthrie Gap Road	1 <b>13</b> S-R	Bulls Gap	0.13	0	15	PVD	19	3	
/ickham Hollow Road	Hwy 70 State Route	Dead End,	Rogersville	0.60	0	14	PVD	18	3	
/idow Hollow Road	Van Hill Road	Van Hill Road Creek	Beech	1.30	50	18	PVD	22	2	
		Creek	Comment	Deed:	5-08-1	986,				
Vilder Road	Hwy 66 North	Dead End,	Clinch	0.40	0	10	PVD	14	3	
/ill Road	Stanley Valley	Dead End , Sur	goinsville	0.25	50	12	GRV	14	3	
			Comment	Appro	val Oct.	27, 200	3 Coun	ty Ct.		
Vill Simpson Road	Goshen Valley Road	California Ave,	C-hurch Hill	0.30	0	15	PVD	19	3	
Villard Lawson Road	Hwy 70 North	Perry Smith Roa	d, Rogersville	0.50	0	14	PVD	18	3	
Villiams Lane	Williams Road	Dead End,	Surgoinsville	1.60	0	14	PVD	18	3	
Villiams Rd	Highway 346	Surgoinsville City	y Limits	2.30	0	18	ASP	20	1	
/illis Drive	Laurel Branch Road	Dead End,	Rogersville	0.60	0	12	PVD	16	3	
Villis Lane	Magnolia Road	Dead End,	Surgoinsville	0.20	50	20	PVD	24	1	

Road	Ве	eginning/Ending		Length (MI)	ROW	Surf Width	Surf Type	Roadbed	Class	
Willis Road	Bear Hollow Road	Dead End,	Rogersville	0.40	30	14	PVD	18	3	
			Comment	Deed:	6-15-	1973,				
Willow Creek Drive	Kite Road	Dead End	Surgoinsville	0.50	50	20	PVD	24	1	
			Comment	Approv	ed Aug	g.23rd,20	006 by (	Co.Ct.		
Willow Ridge Road	Harris Town Road	Dead End,	St. Clair	0.20	50	14	PVD	18	3	
·			Comment	Deed:	6-16-	2000,				
Willow Road	North Johnson Road	Hwy 70 North,	Rogersville	0.20	0	14	ASP	18	2	
		•	Comment	Resurf	aced A	ugust 20	009- \$93	356.21		
Wind Ridge Road	Old Mill Road	Dead End.	Striggersville	0.05	50	20	PVD	24	1	
			Comment	COUN	TY CO		1-26-20	04		
Winegar Hollow Road	Hwy 70 State Route	Hickory Cove Ro Rogersville	oad,	1.30	0	14	PVD	18	3	
Winegar Road	Winegar Hollow Road	Dead End,	Rogersville	0.75	0	14	PVD	18	3	
Wolfe Branch Road	Hwy 66	Walker Church F	Rd, Bulls Gap	1.50	50	18	PVD	20	2	
			Comment	Deed:	6-23-	1986,				
Wolfe Lane	Wolfe Branch Road	Dead End,	Bulls Gap	0.55	0	12	PVD	16	3	
Wolfe Road	Clinch Valley Road	Dead End,	Clinch	0.80	0	14	PVD	18	3	
			Comment	Speed	Limit 2	0 MPH (	C.CT.11	-26-2007	.Maintained	
Woodland Ave	Shandy Lane	Greenwood St	Persia	0.10	0	18	ASP	20	2	
Woodland Lane	Old Union Road	Carter Valley Ro Hill	ad Church	1.50	0	16	ASP	20	2	
			Comment	2004-5	3057.0	00				
Woods Road	Goshen Valley Road	Dead End,	Church Hill	0.40	50	12	PVD	16	3	
	-		Comment	Deed:	12-05	-1969				
Wright Road	Cloud Creeks Road	Dead End,	Lakeview	0.20	30	14	PVD	18	3	
-			Comment	Deed:	12-05	-1969,				

Road	Beginning/Ending		Length (MI)	ROW	Surf Width	Surf Type	Roadbed	Class	
Y Young Road	Hwy 113 State Route	Bulls Gap-Stc.Clai	r St.	0.50	0	16	PVD	20	2
Youngstock Road	Clinch Valley Road	Cłair Dead End,	Clinch	0.60	0	12	PVD	16	3

Road	Begi	nning/Ending		Length (Mi)	ROW	Surf Width	Surf Type	Roadbed	Class	
7	•									
		•								
Zion Hill Road	Carters Valley Road	City Limits,	Surgoinsville	0.60	30	18	ASP	22	2	
			Comment	Deed:	12-05	5-1969.				

Length ROW Surf Surf Roadbed Class
Road Beginning/Ending (MI) Width Type

Number of Road Segments 992 Total Length 876.96 All Roads in Report

#### RESOLUTION

No.2019103 104

To the HONORABLE MICHAEL HERRELL, Chairman, and Members of the Hawkins County Board of Commission in Regular Session, met this 25th day of March, 2019.

**RESOLUTION IN REF:** 

APPROVAL OF AN OFFER ON COUNTY OWNED PROPERTY

Parcel 62-62-059.00

WHEREAS, when an offer for a county owned tax sale property is less than the amount of liability on record then County Commission must approve to accept the offer for the property.

WHEREAS, parcel 62-62-059.00 in the Third Civil District of Hawkins County was acquired by the county on a delinquent tax sale confirmed August 27, 2014. The property consist of 0.26 acres; and

WHEREAS an offer in the amount of \$100.00 (One Hundred Dollars) has been made on the property which is less than the amount of taxes due at the time of said sale plus the interest incurred since: and

WHEREAS, the Delinquent Tax-Resale Land Committee met on March 6, 2019 and voted to forward offer to full commission for an acceptance vote

THEREFORE, BE IT RESOLVED that approval of the \$100 (One Hundred Dollars) offer be accepted for parcel 62-62-059.00; and

#### FURTHER BE IT RESOLVED that

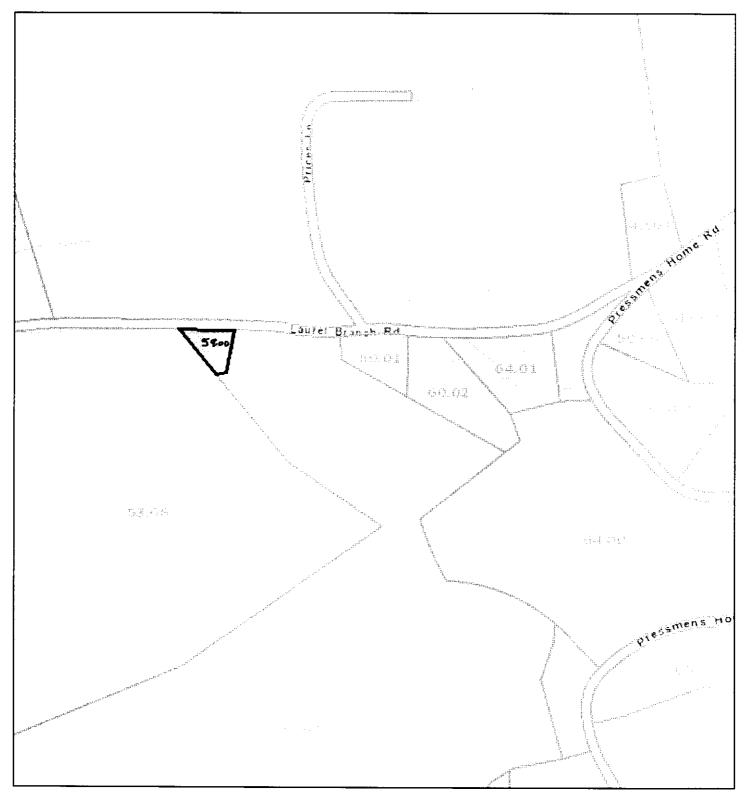
- Said offer will be publicly advertised for 10 days to allow for any additional offers on said property to be received.
- 2. Final sale will be to the highest bidder on said property.

Introduced By Esq. Donnie Talley, Chrmn. Del Tax-Resale Land Comm.	ACTION:	AYE	NAY	PASSED
Seconded By Esq	Roll Call			
Date Submitted 3-//-/9	Voice Vote			
County Clerk Cauch	Absent COMMITTEE ACTION			<del></del>
Ву:				

## OFFERS TO PURCHASE COUNTY OWNED PROPERTY ACQUIRED VIA A DELINQUENT TAX SALE

Parcel Number: District	3	
Confirmed Sale Date :	8/27/2014	<del></del>
oommined bate bate.	0/2//2014	
OFFER for Property	\$	100.00
Date of Offer:	5/25/2018	
Number of Months Owned	40	
Amount Due at Time of Sale Hawkins CountyX	\$	975.65
City		
Interest to Offer Date	\$	325.20
TOTAL VALUE	\$	1,300.85
Made By:		
Name:	Mathew Ball	
Address:	1514 Poor Valley Road	
Phone Number:	Rogersville Tn 37875	
Committee Action:		
Date: <u>3-06-2019</u>		
AcceptedX		
Declined		
Sent to Commission:		
Commission Meeting Date:		
Resolution #		

### Hawkins County - Parcel: 062 059.00



Date: March 11, 2019 County: Hawkins

Owner: HAWKINS COUNTY Address: LAUREL BRANCH RD Parcel Number: 062 059.00

Deeded Acreage: 0.26 Calculated Acreage: 0 Date of Imagery: 2015

TN Comptroller - OLG State of Tennessee, Comptroller of the Treasury, Office of Local Government (OLG) Sources: Esri, HERE, Garmin, USGS, Intermap, INCREMENT P, NRCan, Esri Japan, METI, Esri China (Hong Kong), Esri Korea, Esri (Thailand).



Home About New Search Return to List

County Number: 037

**County Name: HAWKINS** 

Tax Year: 2019

#### **Property Owner and Mailing Address**

Jan 1 Owner: HAWKINS COUNTY 150 E WASHINGTON ST ROGERSVILLE, TN 37857

#### **Property Location**

Address: LAUREL BRANCH RD

Map: 062 Grp:

Ctrl Map: 062 Parcel: 059.00 Pl: S#: 000

#### Value Information

Reappraisal Year:. 2016

Land Mkt Value:

\$2,200

Improvement Value:

\$0

Total Market Appraisal: \$2,200 Assessment %:

Assessment:

\$0

#### **General Information**

Class:

01 - COUNTY

City #:

000 City:

SSD1: District:

000 SSD2:

03 Mkt Area:

Z01

000

# Bldgs:

0 # Mobile Homes:

0

Utilities - Water / Sewer:

00 - PUBLIC / NONE Utilities - Electricity:

01 - PUBLIC

Utilities - Gas / Gas Type:

00 - NONE Zoning:

#### **Subdivision Data**

Subdivision:

Plat Bk:

Plat Pg:

Block:

Lot:

#### **Additional Description**

#### **Building Information**

#### **Extra Features**

#### Sale Information

Sale Date	Price	Book	Page	Vac/Imp	Type Instrument	Qualification
12/11/2014		1148	507	, <b>p</b>	Type modulinem	Qualificación
12/20/1995	\$0	376	723		QC	
09/19/1977	\$0	240	545		40	
07/01/1974	\$0	219	137			

Land Information			
Deed Acres: 0.26 Calc Acres: 0.00 Land Type: 03 - SMALL TRACT Soll Class:	Total Land Units: 0.26 Units: 0.26		
New Search	Return to List View GIS	i Map for this Parcel	
Glossary of Terms	How to Search	Fact Sheet	
<u>Division of Property Assessments</u> <u>Home Page</u>	Comptroller of the Treasury Home Page	State of Tennessee  Home Page	

#### RESOLUTION

No 2019 1 0.3 105

To the HONORABLE MICHAEL HERRELL, Chairman, and Members of the Hawkins County Board of Commission in Regular Session, met this 25th day of March, 2019.

**RESOLUTION IN REF:** 

APPROVAL OF AN OFFER ON COUNTY OWNED PROPERTY

Parcel A-137-D 021.00

WHEREAS, when an offer for a county owned tax sale property is less than the amount of liability on record then County Commission must approve to accept the offer for the property.

WHEREAS, parcel A-137-D- 021.00 in the First Civil District of Hawkins County was acquired by the county on a delinquent tax sale confirmed September 18, 2013 The property consist of 0.37 acres; and

WHEREAS an offer in the amount of \$2,000.00 (Two thousand Dollars) has been made on the property which is less than the amount of taxes due at the time of said sale plus the interest incurred since: and

WHEREAS, the Delinquent Tax-Resale Land Committee met on March 6, 2019 and voted to forward offer to full commission for an acceptance vote.

THEREFORE, BE IT RESOLVED that approval of the \$2,000.00 (Two Thousand Dollar) offer be accepted for parcel A-137-D-021.00; and

#### FURTHER BE IT RESOLVED that

- 1. Said offer be publicly advertised in the local paper for 10 days to allow for any additional offers on said property to be received.
- 2. Final sale will be to the highest bidder on said property.

Introduced By Esq. Donnie Talley, Chrmn. Del Tax-Resale Land Comm.	ACTION:	AYE	NAY	PASSED
Seconded By Esq	Roll Call			
Date Submitted 3-11-19	Voice Vote			
County Clerk Cours	Absent COMMITTEE ACTION			
Ву:				
Chairman				
Mayor	Mayor's Action: Approved		Veto	

## OFFERS TO PURCHASE COUNTY OWNED PROPERTY ACQUIRED VIA A DELINQUENT TAX SALE

Parcel Number:	A 137 D 021.00
District	1
Confirmed Sale Date :	9/18/2013
OFFER for Property	\$2,000.00
Date of Offer:	6/22/2018
Number of Months Owned	51
Amount Due at Time of Sale  Hawkins CountyX	\$4,606.62
City	
Interest to Offer Date	\$1,957.89
TOTAL VALUE	\$6,564.51
Made By: Name: Address: Phone Number:	Tommy Hoard 1738 Old State Hwy 70S Rogersville TN 37857
Committee Action:	
Date: <u>03-06-2019</u>	
AcceptedX	
Declined	
Sent to Commission:	
Commission Meeting Date: Resolution #	



About New Search Return to List

County Number: 037

**County Name: HAWKINS** 

Tax Year: 2019

#### **Property Owner and Mailing Address**

Jan 1 Owner: HAWKINS COUNTY 150 E WASHINGTON ST ROGERSVILLE, TN 37857

#### **Property Location**

Address: OLD STATE HWY 70

Map: 127P Grp: A Ctrl Map: 137D Parcel: 021.00 PI; S/I: 000

#### **Value Information**

Reappraisal Year: 2016

Land Mkt Value: \$10,600 Improvement Value: \$3,000 Total Market Appraisal: \$13,600 Assessment %:

Assessment: \$0

#### General Information

Class: 01 - COUNTY

City #: 000 City: SSD1: 000 SSD2:

000 District: Mkt Area: M01 # Bldgs:

1 # Mobile Homes: Utilities - Water / Sewer: 01 - PUBLIC / PUBLIC Utilities - Electricity: 01 - PUBLIC

00 - NONE Zoning:

Utilities - Gas / Gas Type:

#### **Subdivision Data**

Subdivision:

Plat Bk: Plat Pg: Block: Lot:

#### **Additional Description**

#### **Building Information**

Building # 1

Improvement Type: 20 - STORE Stories:

Living/Business Sq. Ft.: 720

Foundation: 02 - CONTINUOUS FOOTING Floor System: 01 - SLAB ON GRADE **Exterior Wall:** 07 - CONCRETE BLOCK Structural Frame:

Roof Framing: 02 - GABLE/HIP Roof Cover/Deck: 03 - COMPOSITION SHINGLE Cabinet/Millwork: 01 - MINIMUM 01 - CONCRETE FINISH Floor Finish:

Plumbing Fixtures: 0

Interior Finish: 03 - CEILING FIN ONLY AVG Paint/Decor: 01 - MINIMUM Heat and A/C:

Bath Tile:

00 - NONE

Shape:

01 - RECTANGULAR DESIGN

Electrical: 03 - AVERAGE

Quality:

00 - BELOW AVERAGE

Act Yr Built:

1986

Condition:

P - POOR CONDITION

**Building Areas:** 

Area: 20

Sq Ft: 720

Area: CAN Sq Ft: 120

#### **Extra Features**

#### Sale Information

Sale Date	Price	Book	Page	Vac/Imp	Type Instrument	Qualification
09/19/2013	\$0	1105	709	•	••	•
07/17/2001	\$30,000	430	578	IMPROVED	WD	G
05/07/1998	\$25,000	399	567	IMPROVED	WD	A
12/22/1992	\$13,350	351	364	IMPROVED	WD	A
05/14/1991	\$16,000	338	210	IMPROVED	WD	М
01/09/1990	\$0	328	850			
03/27/1986	\$0	296	637			
12/28/1978	\$0	248	888			
09/10/1973	\$0	210	70			

#### **Land Information**

Deed Acres: 0.37

Calc Acres: 0.00

Total Land Units: 156.00

Land Type: 10 - COMMERCIAL

Soil Class:

Units: 156.00

New Search

Return to List

View GIS Map for this Parcel

Glossary of Terms

<u>Division of Property Assessments</u> Home Page

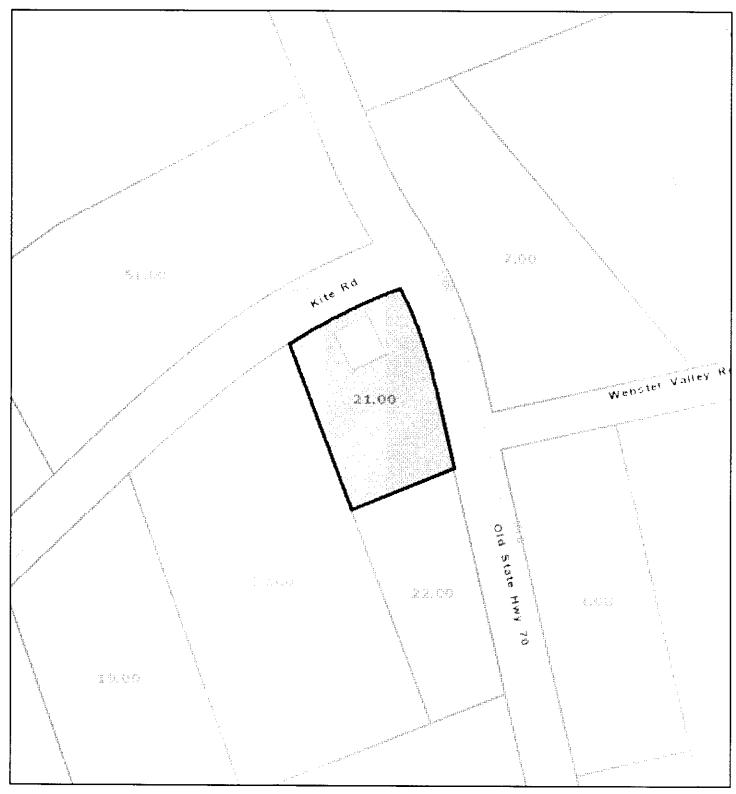
**How to Search** 

Comptroller of the Treasury Home Page

Fact Sheet

State of Tennessee <u>Home Page</u>

### Hawkins County - Parcel: 137D A 021.00



Date: March 11, 2019 County: Hawkins

Owner: HAWKINS COUNTY Address: OLD STATE HWY 70 Parcel Number: 137D A 021.00

Deeded Acreage: 0.37 Calculated Acreage: 0 Date of Imagery: 2015

TN Comptroller - OLG State of Tennessee, Comptroller of the Treasury, Office of Local Government (OLG) Sources: Esri, HERE, Garmin, USGS, Intermap, INCREMENT P, NRCan, Esri Japan, METI, Esri China (Hong Kong), Esri Korea, Esri (Thailand),

The property lines are compiled from information maintained by your local county Assessor's office but are not conclusive evidence of property ownership in any court of law.

#### RESOLUTION

No20191 03 106

To the HONORABLE MICHAEL HERRELL, Chairman, and Members of the Hawkins County Board of Commission in Regular Session, met this 25th day of March, 2019.

**RESOLUTION IN REF:** 

APPROVAL OF AN OFFER ON COUNTY OWNED PROPERTY

Parcel 113 007.01

WHEREAS, when an offer for a county owned tax sale property is less than the amount of liability on record then County Commission must approve to accept the offer for the property.

WHEREAS, parcel 113 007.01 in the Fourth Civil District of Hawkins County was acquired by the county on a delinquent tax sale confirmed September 18, 2013. The property consist of 1.19 acres; and

WHEREAS an offer in the amount of \$50.00 (Fifty Dollars) has been made on the property which is less than the amount of taxes due at the time of said sale plus the interest incurred since: and

WHEREAS, the Delinquent Tax-Resale Land Committee met on March 6, 2019 and voted to forward offer to full commission for an acceptance vote.

THEREFORE, BE IT RESOLVED that approval of the \$50. (Fifty Dollars) offer be accepted for parcel 113 007.01 and

#### FURTHER BE IT RESOLVED that

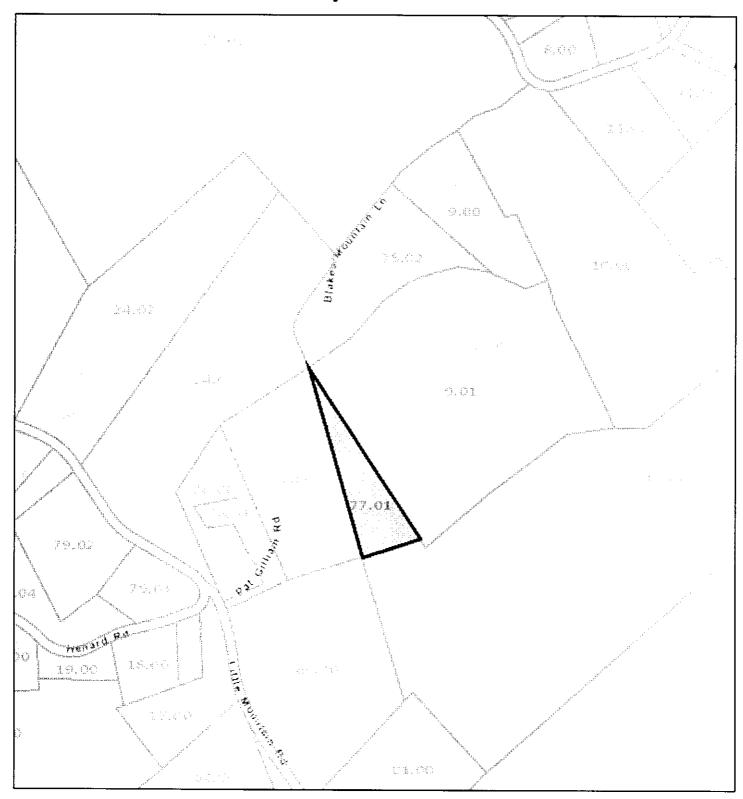
- 1. Said offer will be publicly advertised for 10 days to allow for any additional offers on said property to be received.
- 2. Final sale will be to the highest bidder on said property.

Introduced By Esq. Donnie Talley, Chrmn. Del Tax-Resale Land Comm.	ACTION:	AYE	NAY	PASSED
Seconded By Esq	Roll Call			
Date Submitted 3-11-19	Voice Vote			
County Clerk County	Absent COMMITTEE ACTION			
Ву:				
Chairman				
Mayor N	layor's Action: Approved		Veto	

## OFFERS TO PURCHASE COUNTY OWNED PROPERTY ACQUIRED VIA A DELINQUENT TAX SALE

Parcel Number:	113 007.01
District	4
Confirmed Sale Date :	9/18/2013
OFFER for Property	\$50.00
Date of Offer:	2/8/2019
Number of Months Owned	65
Amount Due at Time of Sale	\$ 912.41
Hawkins CountyX	
City	
Interest to Offer Date	\$ 494.00
TOTAL VALUE	\$ 1,406.41
Made By: Name: Address: Phone Number:	Benny Lane 1000 Blake's Mountain Lane Rogersville Tn 37857
Committee Action: Date: 09/18/2013	
AcceptedX	
Declined	
Sent to Commission:	
Commission Meeting Date:  Resolution #	

### Hawkins County - Parcel: 113 077.01



Date: March 11, 2019 County: Hawkins

Owner: HAWKINS COUNTY Address: TUGGLE HILL OFF Parcel Number: 113 077.01 Deeded Acreage: 1.19 Calculated Acreage: 0 Date of Imagery: 2015

TN Comptroller - OLG State of Tennessee, Comptroller of the Treasury, Office of Local Government (OLG) Sources: Esri, HERE, Garmin, USGS, Intermap, INCREMENT P, NRCan, Esri Japan, METI, Esri China (Hong Kong), Esri Korea, Esri (Thailand),

## State of Tennessee Comptroller of the Treasury Real Estate Assessment Data

Home About New Search

County Number: 037

County Name: HAWKINS

Tax Year: 2019

#### **Property Owner and Mailing Address**

Jan 1 Owner: HAWKINS COUNTY 150 E WASHINGTON ST ROGERSVILLE, TN 37857

#### **Property Location**

Address: TUGGLE HILL

Map: 113 Grp: Ctrl Map: 113 Parcel: 077.01 Pl: S/I: 000

Return to List

#### Value Information

Reappraisal Year: 2016

Land Mkt Value: \$6,000 improvement Value: \$0 Total Market Appraisal: \$6,000 Assessment %: 0

#### **General Information**

Class: 01 - COUNTY

 City #:
 000
 City:

 SSD1:
 000
 SSD2:
 000

 District:
 04
 Mkt Area:
 Q01

# Bldgs: 0 # Mobile Homes: 0

Utilities - Water / Sewer: 00 - PUBLIC / NONE Utilities - Electricity: 01 - PUBLIC

Utilities - Gas / Gas Type: 01 - PUBLIC - NATURAL GAS Zoning:

#### **Subdivision Data**

Subdivision:

Plat Bk: Plat Pg: Block: Lot:

#### **Additional Description**

#### **Building Information**

#### **Extra Features**

#### Sale Information

Sale Date	Price	Book	Page	Vac/Imp	Type Instrument	Qualification
09/19/2013	\$0	1105	709			
08/03/1945	<b>\$</b> 0	96	157			

#### **Land Information**

Land Type: 03 - SMALL TRACT Soil Class: Units: 1.19	
New Search Return to List	View GIS Map for this Parcel
Transport of the second of the	WORK HOME TO A STATE OF THE STA
Glossary of Terms How to Search	Fact Sheet
Division of Property Assessments Comptroller of the Treasu	ary State of Tennessee
Home Page Home Page	Home Page

#### RESOLUTION

### No20191 03 107

To the HONORABLE MICHAEL HERRELL, Chairman, and Members of the Hawkins County Board of Commission in Regular Session, met this 25th day of March, 2019.

**RESOLUTION IN REF:** 

APPROVAL OF AN OFFER ON COUNTY OWNED PROPERTY

Parcels 122 052.00 and 122 052.01

WHEREAS, when an offer for a county owned tax sale property is less than the amount of liability on record then County Commission must approve to accept the offer for the property.

WHEREAS, parcels 122 052.00 and 122 052.01 in the Second Civil District of Hawkins County was acquired by the county on a delinquent tax sale confirmed December 11, 2014. The property consist of 0.94 and 0.36 acres; and

WHEREAS an offer in the amount of \$1,500.00 (Fifteen Hundred Dollars) has been made on the property which is less than the amount of taxes due at the time of said sale plus the interest incurred since: and

WHEREAS, the Delinquent Tax-Resale Land Committee met on March 6, 2019 and voted to forward offer to full commission for an acceptance vote.

THEREFORE, BE IT RESOLVED that approval of the \$1,500.00 (Fifteen Hundred Dollars) offer be accepted for parcels 122 052.00 and 122 052.01 and

#### FURTHER BE IT RESOLVED that

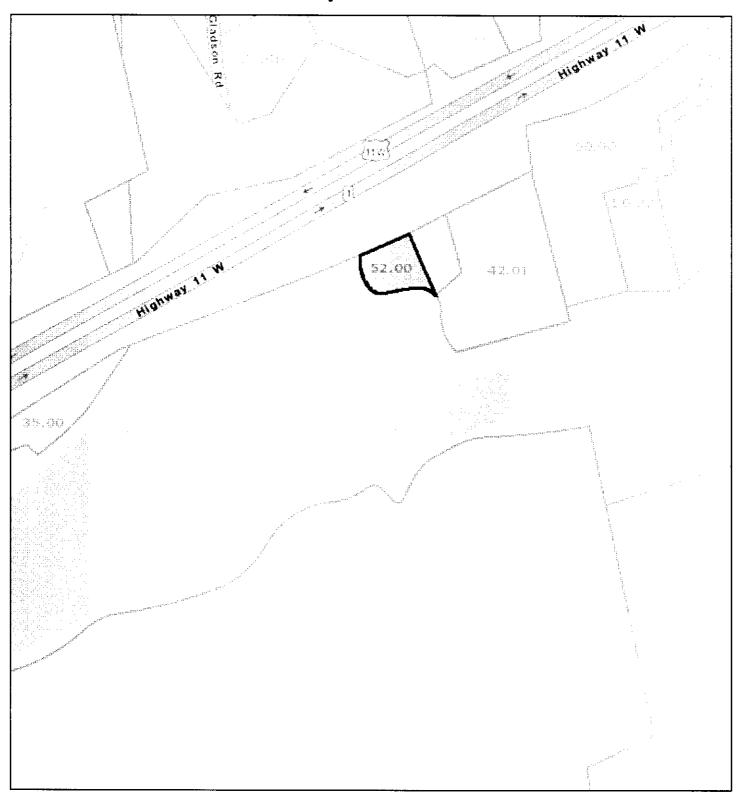
- 1. Said offer will be publicly advertised for 10 days to allow for any additional offers on said property to be received.
- 2. Final sale will be to the highest bidder on said property.

Introduced By Esq. Donnie Talley, Chrmn. Del Tax-Resale Land Comm.	ACTION:	AYE	NAY	PASSED
Seconded By Esq	Roll Call			
Date Submitted 3-//-/9	Voice Vote			
County Clerk County Clerk	Absent COMMITTEE ACTION		<u></u>	<u></u>
ву:				
Chairman				
Mayor	Mayor's Action: Approved		Veto	

## OFFERS TO PURCHASE COUNTY OWNED PROPERTY ACQUIRED VIA A DELINQUENT TAX SALE

Map & Parcel Number: District	122 52.00 & 52.01 (two parcels in offe	<u>er</u> )
Confirmed Sale Date :	12/11/2014	<del>-</del> -
OFFER for Property	\$ 1,500.00	
Date of Offer:	3/6/2019	<del>-</del>
Number of Months Owned	51	_
Amount Due at Time of Sale Hawkins CountyX	\$6,800.96	includes both parcels
City		
Interest to Offer Date	\$ 2,890.68	_
TOTAL VALUE	\$ 9,691.64	_
Made By:		
Name:	Dustin Long	_
Address:	1392 Hwy 31	_
Phone Number:	Mooresburg TN 37811	<del>-</del>
Committee Action:		
Date <u>03-06-2019</u>		
AcceptedX		
Declined		
Sent to Commission:		
Commission Meeting Date: Resolution #		_

### Hawkins County - Parcel: 122 052.00



Date: March 8, 2019 County: Hawkins

Owner: HAWKINS COUNTY Address: HWY 11 W

Parcel Number: 122 052.00

Deeded Acreage: 0.94 Calculated Acreage: 0 Date of Imagery: 2015

TN Comptroller - OLG State of Tennessee, Comptroller of the Treasury, Office of Local Government (OLG) Sources: Esri, HERE, Garmin, USGS, Intermap, INCREMENT P, NRCan, Esri Japan, METI, Esri China (Hong Kong), Esri Korea, Esri (Thailand).

The property lines are compiled from information maintained by your local county Assessor's office but are not conclusive evidence of property ownership in any court of law.

## State of Tennessee Comptroller of the Treasury Real Estate Assessment Data

Home About New Search

County Number: 037

**County Name: HAWKINS** 

Tax Year: 2019

01 - PUBLIC

#### **Property Owner and Mailing Address**

Jan 1 Owner: **HAWKINS COUNTY** 150 E WASHINGTON ST ROGERSVILLE, TN 37857

#### **Property Location**

Address: HWY 11 W

Map: 122 Grp: Ctrl Map: 122 Parcel: 052.00 PI: S/I: 000

Return to List

#### Value Information

Reappraisal Year: 2016

Land Mkt Value: \$15,900 Improvement Value: Total Market Appraisal: \$15,900 Assessment %: 0 Assessment: \$0

#### General Information

Class: 01 - COUNTY

City #: 000 City: SSD1: 000 SSD2: 000 District: 02 Mkt Area: L01

# Bldgs: 0 # Mobile Homes: Utilities - Water / Sewer:

00 - PUBLIC / NONE Utilities - Electricity: Utilities - Gas / Gas Type: 00 - NONE Zoning:

#### **Subdivision Data**

Subdivision:

Plat Bk: Plat Pg: Block: Lot:

#### **Additional Description**

#### **Building Information**

#### **Extra Features**

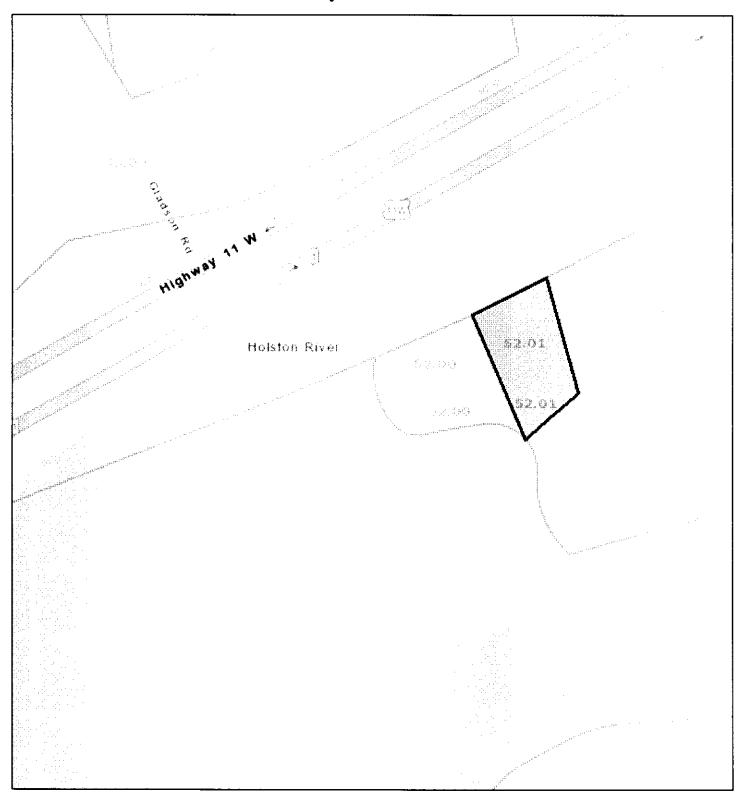
#### Sale Information

Sale Date	Price	Book	Page	Vac/Imp	Type Instrument	Qualification
12/11/2014		1148	507			
02/09/1967	\$0	146	606			

#### **Land Information**

Deed Acres: 0,94	Calc Acres: 0	.00 1	Fotal Land Units: 0.9	4		-
Land Type: 03 - SMALL T	RACT S	ioil Class:	<b>Units:</b> 0.94			-
	New Sea	arch	Return to List	View GIS Map for th	nis Parcel	ł
9	Glossary of Tern	<u>ns</u>	How to Search	!	Fact Sheet	
Divisi	on of Property Asses	ssments	Comptroller of the Trea	sury <u>St</u>	tate of Tennessee	
	Home Page		Home Page		Home Page	

### Hawkins County - Parcel: 122 052.01



Date: March 8, 2019 County: Hawkins

Owner: HAWKINS COUNTY Address: HWY 11 W Parcel Number: 122 052.01 Deeded Acreage: 0.36

Deeded Acreage: 0.36 Calculated Acreage: 0 Date of Imagery: 2015

TN Comptroller - OLG State of Tennessee, Comptroller of the Treasury, Office of Local Government (OLG) Sources: Esri, HERE, Garmin, USGS, Intermap, (NCREMENT P, NRCan, Esri Japan, METI, Esri China (Hong Kong), Esri Korea, Esri (Thailand). State of Tennessee Comptroller of the Treasury
Real Estate Assessment Data

Home About New Search Return to List

County Number: 037

County Name: HAWKINS

Tax Year: 2019

#### **Property Owner and Mailing Address**

Jan 1 Owner: HAWKINS COUNTY 150 E WASHINGTON ST **ROGERSVILLE, TN 37857** 

#### **Property Location**

Address: HWY 11 W

Map: 122 Grp: Ctrl Map: 122 Parcel: 052.01 PI: S/I: 000

#### Value Information

Reappraisal Year: 2016

Land Mkt Value:

\$11,100

Improvement Value:

Assessment %:

Total Market Appraisal: \$11,100

Assessment:

\$0

#### General Information

Class:

01 - COUNTY

City #:

City: 000

SSD1:

000 SSD2:

000 L01

District: # Bldgs:

Mkt Area: 0 # Mobile Homes:

0

Utilities - Water / Sewer:

00 - PUBLIC / NONE Utilities - Electricity:

01 - PUBLIC

Utilities - Gas / Gas Type:

00 - NONE Zoning:

#### **Subdivision Data**

Subdivision:

Plat Bk:

Plat Pg:

Block:

Lot:

#### **Additional Description**

#### **Building Information**

#### **Extra Features**

#### Sale Information

Sale Date	Price	Book	Page	Vac/Imp	Type Instrument	Qualification
12/11/2014		1148	507	-	•	
02/09/1967	\$0	146	606		WD	

#### **Land Information**

Deed Acres: 0.36 Cand Type: 03 - SMALL TRA	Calc Acres: 0.00 ACT Soil Class:	Total Land Units: 0.36 Units: 0.36	
	New Search	Return to List Vi	iew GIS Map for this Parcel
Gie	ossary of Terms	How to Search	Fact Sheet
Division	of Property Assessments Home Page	Comptroller of the Treasury Home Page	State of Tennessee  Home Page

2019 103 108

TO THE HONORABLE MIKE HERRELL, CHAIRMAN, AND MEMBERS OF THE HAWKINS COUNTY BOARD OF COMMISSIONERS IN REGULAR SESSION, MET THIS 25th DAY OF MARCH, 2019.

#### RESOLUTION IN REFERENCE: BUDGET AMENDMENT - GENERAL FUND

	ne following budget amendments are t	peing requested a	as listed below	•	
Account Number	Description				
Humbu	CHANCERY COURT	Current Budget			Amended Budget
	Increase Expenditure		Increase		
53400-169	Part Time Personnel	0.00	5,000.00		5,000.00
	Decrease Fund Balance			Decrease	
39000	Unassigned Fund Balance	4,084,202.00		(5,000.00)	4,079,202.00
	Sub-total Fund Balance	4,084,202.00	0.00	(5,000.00)	4,079,202.00
	Sub-total Expenditures	\$ 0.00	\$ 5,000.00	\$ 0.00	\$ 5,000.00
	The above increase is to establish a Part-T	ime line item for the	Chancery Court	budget. This wil	I cover training
of new emp	loyees by retiring employees. This budget ar	mendment was appre	oved by the Budg	get Committee o	on 1/22/19.
	ELECTION COMMISSION				
	Increase Expenditures		Increase		
51500-103	Assistant (In Training)	0.00	9,000.00		9,000.00
51500-201	Social Securtiy	13,068.00	689.00		13,757.00
51500-204	State Retirement	11,612.00	781.00		12,393.00
	Decrease Expenditure			Decrease	
51500-193	Election Workers	80,000.00		(10,470.00)	69,530.00
	Sub-total Expenditures	\$ 104,680.00	10,470.00	(10,470.00)	104,680.00
	The above increase is to establish a Assista				
	on Commission budget. This is to train a rep				
	osition running from April 1st through June 3	30th. It is funded fror	n a transfer from T	within the Elect	ion
Commission	n's Budget.				
					Amended
		Current Budget	Increase	Decrease	Budget
	Page Totals- Unassigned Fund Balance	\$ 4,084,202.00			
	Page Totals- Expenditures	\$ 104,680.00	\$ 15,470.00	\$ (10,470.00)	\$ 109,680.00
INTRODUCEI	D BY: John Metz		ESTIMATED CO	ST	
SECONDED I		_	PAID FROM		GENERAL FUND
SECONDED		<del></del>	TAIDTROW		OCHERAL FORD
ACTION:	AYE NAY	_	DATE SUBMITT	ED 3-1	<u> </u>
ROLL CALL		_	COUNTY CLER	K: NANCYA.	DAVIS
VOICE VOTE		_	BY: A	va	James
ABSENT		<u>—</u> .		()	
COMMITTEE	ACTION:		APPROVED		DISAPPROVED
	CHAIRMAN:			-	•
	OFFICIONIA.				
Mayor			Mayor's Action:	Approved	Veto

Jim Lee

Budget Amendment: General Fund County Commission Meeting

Date: March 25, 2019

Account Number	Description							Γ	
	COURTROOM SECURITY		Current Budget						Amended Budget
	Increase Expenditure				Increase				
53920-790	Other Equipment		5,000.00		90,177.00	T			95,177.00
	Decrease Reserve					Γ	Decrease		<u> </u>
34520	Restricted for Administration of Justice	1	608,373.00			T	(9,018.00)	T	599,355.00
	Increase Revenue	T	·	Γ	Increase	Γ	<u>, , , , , , , , , , , , , , , , , , , </u>		,,,,
46980	Other State Grants	T	50,000.00		81,159.00	T		T	131,159.00
	Sub-total Expenditures	\$	5,000.00	\$	90,177.00	s	0.00	S	95,177.00
	Sub-total Reserve	\$	608,373.00	_	0.00	_	(9,018.00)	\$	599,355.00
	Sub-total Revenue	\$	50,000.00	•	81,159.00	\$	0.00	1	131,159.00
	The above increases and transfer will budge	t a	Courtroom Se	cu	rity grant and	d ti	he required \$	9,0	18.00
County mat								Γ	
	PARKS AND FAIR BOARDS		Current Budget						Amended Budget
	Increase Expenditure				Increase				
56700-189	Other Salaries & Wages (Vacation Pay)		0.00		4,109.00				4,109.00
	Decrease Reserve						Decrease		·
34710	Assigned for General Government	T	130,806.00	T		┪	(4,109.00)	T	126,697.00
	Sub-total Expenditures	\$	0.00	\$	4,109.00	s	0.00	\$	4,109.00
	Sub-total Reserve	\$	130,806.00	\$	0.00	<del>-</del>	(4,109.00)	-	126,697.00
	The above transfer is to cover the cost of the	e va	cation days pa	aid	out to the fo	rm	ner park supe	rvis	
his leaving t	the position.			Γ	-				<u> </u>
		Π				Г			
		Τ			·•·			T	
		T	,					-	<del></del> -
		✝	11 <del>11</del> 1	T		H		H	<del></del>
							_		
		┖		L.,		L			
		L							
		L							
		L							
		_				L			,
		<u> </u>		_		L		_	
		ļ	<u> </u>		***	L			
			Current				D		Amended
	Page Totale Evanuelitures		Budget	•	Increase		Decrease		Budget
	Page Totals - Expenditures	\$	5,000.00	<b>&gt;</b>	94,286.00	\$	0.00		99,286.00
	Page Totals- Restricted for/Assigned for		739,179.00		0.00	_	(13,127.00)		726,052.00
	Page Totals-Revenue	\$	50,000.00	\$	81,159.00	\$	0.00	\$	131,159.00

TO THE HONORABLE MIKE HERRELL, CHAIRMAN, AND MEMBERS OF THE HAWKINS COUNTY BOARD OF COMMISSIONERS IN REGULAR SESSION, MET THIS 25th DAY OF MARCH, 2019.

#### RESOLUTION IN REFERENCE: BUDGET AMENDMENT - SOLID WASTE FUND

T	he following budget amendments are I	being	g requested	as listed belov	w:	
Account Number	Description					
	WASTE COLLECTION		Current Budget			Amended Budget
	Increase Expenditures			Increase		
55731-718	Motor Vehicles		313,784.00	313,784.00		627,568.00
55731-399	Other Contracted Sevices (auction fees)		29,145.00	22,939.00		52,084.00
	Increase Revenue			Increase		02,004.00
44530	Sale of Equipment		352,229.00	336,723.00		688,952.00
17000	Sub-total Expenditures	\$	342,929.00	T	\$ 0.00	
	Sub-total Revenue	\$	352,229.00			
	The above increases are needed to budge					
in sovenue t		in e	xpenditures the	e purchase of ne	ew trash trucks : T	ano budget
in revenue i	he sale of the old trash trucks.	-				
		-		<u> </u>		
		+				
		+				
		$\dashv$	<del>"</del>		-	<u> </u>
		+			<del>-</del>	
		+		<u>-</u>	_	
		+-				
		+-				
	-	<u> </u>				
. <u></u>						
			_		]	
			<u> </u>			
-			Current			Amended
			Budget	Increase	Decrease	Budget
	Page Totals- Expenditures	\$	342,929.00			
	Page Totals- Revenue	\$	352,229.00	\$ 336,723.00	\$ 0.00	\$ 688,952.00
INTRODUCE	D BY: John Metz			ESTIMATED CO	OS <u>T</u>	
SECONDED E	BY:			PAID FROM		SOLID WASTE FUND
ACTION:	AYE NAY	_		DATE SUBMITT	5-/ED 3-/	11-19
ROLL CALL				COUNTY CLER	K: NANCY 4.	DAVIS
VOICE VOTE		_		BY:	nce/	James
ABSENT		_		- •	0	,
COMMITTEE	ACTION:			APPROVED		DISAPPROVED
	CHAIRMAN:				-	

Mayor's Action: Approved\_\_\_\_\_ Veto\_\_

Jim Lee

Mayor\_\_\_

### RESOLUTION NO. <u>2019 1 03 1 10</u>

TO THE HONORABLE MICHAEL J. HERRELL, CHAIRMAN, AND MEMBERS OF THE HAWKINS COUNTY BOARD OF COMMISSIONERS IN REGULAR SESSION, MET THIS  $25^{\text{TH}}$  DAY OF MARCH 2019.

### RESOLUTION IN REF: GENERAL PURPOSE SCHOOL FUND BUDGET AMENDMENT

WHEREAS, the Hawkins County Board of Education has approved the attached budget amendment to the General Purpose School Fund, and now requests approval of said amendment by the Hawkins County Board of Commissioners.

NOW THEREFORE BE IT RESOLVED THAT the Hawkins County Board of Commissioners, meeting in regular session, March 25, 2019, go on record as passing this resolution.

Introduced by Esq. John Metz	Estimated Cos	t:
Seconded by Esq.	Paid From	Fund
ACTION: Aye Nay	Date Submitte	d <u>3-11-19</u>
Roll Call	1/	Nancy A. Davis
Voice Vote	By: Malle	at & Cours
Absent		0
COMMITTEE ACTION:	APPROVED	DISAPPROVED
CHAIRMAN: Michael J. Herrell		
Ву:		
Mayor:	Mayor's Action: Appre	oved Veto
Jim Lee		

**FUND: 141 GENERAL PURPOSE SCHOOL FUND** 

AMENDMENT NUMBER: 6

DATE: March 25, 2019

ORIGINAL BUDGET AMOUNT PREVIOUS AMENDMENTS TOTAL

350,396.39 56,120,637.39 6,450.00

55,770,241.00

REQUESTED AMENDMENT TOTAL

56,127,087.39

Daga Cada	ACCOUNT NO	DESCRIPTION	CURRENT BUDGET	INCREASE	DECREASE	AMENDED BUDGET
Desc Code	ACCOUNT NO	EXPENDITURES	BODGET	INCKEASE	DECKEASE	- 50502.
		EXPENDITORES				
		71150 ALTERNATIVE INSTRUCTION PROG	RAM			
1	71150-790	Other Equipment	5,668.00	4,000.00		9,668.0
	71130 .30	Subtotal	5,668.00	4,000.00	-	9,668.0
						-
		72130 OTHER STUDENT SUPPORT	-	·		
2	72130-499-FRC	Other Supplies and Materials	8,107.88	250.00		8,357.8
3	72130-599-TOY	Other Charges	183.00	2,200.00		2,383.0
		Subtotal	8,290.88	2,450.00	-	10,740.8
	<u> </u>	72320 DIRECTOR OF SCHOOLS				
4	72320-101	County Official/Administrative Officer	93,948.00	5,526.00		99,474.0
4	72320-189	Other Salaries & Wages	19,200.00	8,000.00		27,200.0
4	72320-201	Social Security	11,275.00	839.00	***	12,114.0
4	72320-204	State Retirement	17,538.00	1,217.00		18,755.0
4	72320-212	Employer Medicare	2,637.00	196.00		2,833.0
<u>:</u>	72000	Subtotal	144,598.00	15,778.00	-	160,376.0
	<u> </u>					
<u> </u>		72310 BOARD OF EDUCATION				
4	72310-210	Unemployment Compensation	49,661.00		15,778.00	33,883.0
		Subtotal	49,661.00	-	15,778.00	33,883.0
	-	REVENUES				
1	44570	Contributions and Gifts	6,050.00	4,000.00		10,050.0
2	44570-FRC	Contributions and Gifts	2,107.88	250.00	-	2,357.8
3	44570-TOY	Contributions and Gifts	-	2,200.00	-	2,200.0
	,,,,,,,,,,,,,,,,,,,,,,,,,,,,,,,,,,,,,,,	Subtotal	8,157.88	6,450.00	-	14,607.8
		TOTAL EXPENDITURES	208,217.88	22,228.00	15,778.00	214,667.8
		TOTAL REVENUES	8,157.88	6,450.00		14,607.8
	This budget amend	dment is to budget for the following:				
1	To budget a Dollar General Literacy Foundation Grant for Pathways Alternative School to purchase technology equipment.					
2	To budget a donation received for the Family Resource Center.					

#### CERTIFICATE OF ELECTION OF NOTARIES PUBLIC

Resolution No. 2019/03/11

#### AS CLERK OF THE COUNTY OF HAWKINS, TENNESSEE I HEREBY CERTIFY THAT THE FOLLOWING WERE ELECTED TO THE OFFICE OF: NOTARY PUBLIC APPROVAL DURING THE MARCH 25, 2019 MEETING OF THE GOVERNING BODY:

HOME ADDRESS BUSINESS NAME 1049 ROTHERWOOD DRIVE JOHNSON-ARROWOOD FUNERAL HOME

•	1049 ROTHERWOOD DRIVE	JOHNSON-ARROWOOD FUNERAL HOME
1. BRIAN ARROWOOD	KINGSPORT, TN. 37660	CHURCH HILL,TN 37642
	812 S. SHERBROOKE CIRCLE	TENNESSEE TITLE LOANS
2. AMY N. COLE	MOUNT CARMEL, TN 37645	KINGSPORT, TN 37660
	542 CEDAR STREET	SELF
3. TRISTA DEMORANVILLE	MOUNT CARMEL, TN 37645	MOUNT CARMEL, TN 37645
	111 BRADSHAW DRIVE	SELF
4. MANDY HAGA	ROGERSVILLE, TN. 37857	CHURCH HILL,TN 37642
	1704 BIRCHFIELD PVT COURT	JOHNSON-ARROWOOD FUNERAL HOME
5. H.L. JOHNSON	MOUNT CARMEL, TN 37645	CHURCH HILL,TN 37642
	337 SHELBY AVENUE	EASTMAN CREDIT UNION
6. ANISA P. KILGORE	CHURCH HILL, TN 37642	KINGSPORT, TN 37660
	114 CRAWDAD DRIVE	JOHNSON-ARROWOOD FUNERAL HOME
7. HUNTER WYATT LANE	FORT BLACKMORE, VA 24250	CHURCH HILL,TN 37642
	144 ASHLEY DRIVE	SHORT MOUNTAIN TRUCKING
B. SARA C. MULLINS	MOUNT CARMEL, TN 37645	MOORESBURG, TN 37811
	6753 CARTERS VALLEY RD LOT 29	BRACKEN PAVING
9. CORY SCOTT MOORE	CHURCH HILL, TN 37642	BLOUNTVILLE, TN 37617
	319 ALLENWOOD LANE	EASTMAN CREDIT UNION
10. BRIDGET N. SANDIDGE	SURGOINSVILLE, TN 37873	ROGERSVILLE, TN. 37857
	104 OLD PERSIA ROAD	PERSIA GENERAL STORE
11. VICKI N. SEAY	ROGERSVILLE, TN. 37857	ROGERSVILLE, TN. 37857
	225 UNION HOLLOW ROAD	CASH EXPRESS LLC.
12. DAVINA D. SWORD	CHURCH HILL, TN 37642	MOUNT CARMEL, TN 37645
	555 BUTCHER VALLEY ROAD	SELF
13. DEBORAH R. TRUESDALE	ROGERSVILLE, TN. 37857	
	918 TARPINE VALLEY ROAD	SELF
14. KELLY WEBSTER	ROGERSVILLE, TN. 37857	
	<u> </u>	
	į	1
	į	
	I	
	I	i .

Clerk of the County of Hawkins, Tennessee

#### MINUTES OF REGULAR SESSION OF HAWKINS COUNTY COMMISSION MEETING

FEBRUARY 25, 2019 AT 6:00 P.M.

PRESENT:

**20 COMMISSIONERS** 

PRESENT:

GEORGE BRIDWELL SYBLE VAUGHAN TRENT

**JEFF BARRETT** KEITH GIBSON TOM KERN

DANNY ALVIS CHARLES HOUSEWRIGHT CHARLES THACKER DAWSON FIELDS VALERIE M. GOINS HANNAH G. SPEAKS GLENDA DAVIS MARK DEWITTE

JOHN METZ

NANCY BARKER LARRY CLONCE RICK BREWER BOB EDENS

MICHAEL J. HERRELL DONNIE TALLEY

ABSENT:

RAYMOND JESSEE

COMMISSIONER SPEAKS AND COMMISSIONER EDENS CAME IN AFTER THE MEETING STARTED

- OFFICE AND COMMITTEE REPORTS
  - --MATT HIXON DIRECTOR OF SCHOOLS FOR HAWKINS COUNTY
  - -- RANDY SENSABAUGH SPOKE ON WATER FOR MT. ZION ROAD
  - --COMMISSIONER BARKER ANNUAL REPORT 2018 FROM INDUSTRIAL BOARD (NETWORKS)
  - -- T.E.M.A. ON SITE THROUGHOUT HAWKINS CO. CONCERNING FLOODING & ROAD DAMAGE
  - -- COMMISSIONER GIBSON POSSIBLE UPDATE FROM BALLAD HEALTH FROM MS. COOK
- REPORTS READ INTO THE MINUTES AND FILED WITH THE COUNTY CLERK'S OFFICE... -- HAWKINS COUNTY MAYOR'S OFFICE - BALANCE SHEETS & SUMMARY FINANCIAL STATEMENTS (ALL FUNDS) FOR JULY 1, 2018 - DECEMBER 31, 2018

MINUTES OF THE JANUARY 28, 2019 MEETING WERE APPROVED... 19 YES, 2 ABSENT

#### **RESOLUTIONS 2019/02:**

2019/02/01 APPROVAL OF APPOINTMENT/REAPPOINTMENT OF COUNTY AGRICULTURAL **EXTENSION COMMITTEE** 

\*MOTION BY CHARLES THACKER, SECOND BY VALERIE GOINS

YES:

HERRELL, BRIDWELL, BARRETT, GIBSON, KERN, ALVIS, HOUSEWRIGHT,

THACKER, FIELDS, GOINS, SPEAKS, DAVIS, DEWITTE, METZ, BARKER, CLONCE,

**BREWER, TALLEY** 

ABSTAIN: TRENT

ABSENT: JESSEE, EDENS

APPROVED BY ROLL CALL

YES 18 NO 0 ABSTAIN 1 ABSENT 2

2019/02/02 BUDGET SUB-COMMITTEE APPOINTMENTS FOR FY 2018-19 - CORRECTION ON PAGE 2. 3RD PARAGRAPH - "CHANGE FIRST LINE FROM MAXIMUM OF FIVE **MEMBERS TO MINIMUM OF 5 MEMBERS"** \*MOTION BY JOHN METZ, SECOND BY MARK DEWITTE

YES:

HERRELL, BRIDWELL, BARRETT, GIBSON, KERN, ALVIS, HOUSEWRIGHT,

THACKER, FIELDS, GOINS, SPEAKS, DAVIS, DEWITTE, METZ, BARKER, CLONCE,

BREWER, TALLEY

ABSTAIN: TRENT, BREWER

**JESSEE** ABSENT:

APPROVED BY ROLL CALL

YES 18 NO 0 ABSTAIN 2 ABSENT 1

### 2019/02/03 APPROVAL TO PROPERLY DISPOSE OF SURPLUS PROPERTY FROM OFFICES AND DEPARTMENTS

\* MOTION BY NANCY BARKER, SECOND BY JOHN METZ

YES:

HERRELL, BRIDWELL, TRENT, BARRETT, GIBSON, KERN, ALVIS,

HOUSEWRIGHT, THACKER, FIELDS, GOINS, SPEAKS, DAVIS, DEWITTE,

METZ, BARKER, CLONCE, BREWER, EDENS, TALLEY

ABSENT: JESSEE

APPROVED BY ROLL CALL

YES 20 NO 0 ABSTAIN 0 ABSENT 1

### 2019/02/04 BUDGET AMENDMENT – GENERAL FUND \*MOTION BY JOHN METZ. SECOND BY DAWSON FIELDS

YES:

HERRELL, BRIDWELL, TRENT, BARRETT, GIBSON, KERN, ALVIS,

HOUSEWRIGHT, THACKER, FIELDS, GOINS, SPEAKS, DAVIS, DEWITTE,

METZ, BARKER, CLONCE, BREWER, EDENS, TALLEY

ABSENT: JESSEE

APPROVED BY ROLL CALL

YES 20 NO 0 ABSTAIN 0 ABSENT 1

### 2019/02/05 BUDGET AMENDMENT – GENERAL FUND \*MOTION BY JOHN METZ, SECOND BY DAWSON FIELDS

YES:

HERRELL, BRIDWELL, TRENT, BARRETT, GIBSON, KERN, ALVIS,

HOUSEWRIGHT, THACKER, FIELDS, GOINS, SPEAKS, DAVIS, DEWITTE,

METZ, BARKER, CLONCE, BREWER, EDENS, TALLEY

ABSENT: JESSEE

APPROVED BY ROLL CALL

YES 20 NO 0 ABSTAIN 0 ABSENT 1

### 2019/02/06 BUDGET AMENDMENT – DRUG FUND \*MOTION BY JOHN METZ, SECOND BY MARK DEWITTE

YES:

HERRELL, BRIDWELL, TRENT, BARRETT, GIBSON, KERN, ALVIS,

HOUSEWRIGHT, THACKER, FIELDS, GOINS, SPEAKS, DAVIS, DEWITTE,

METZ, BARKER, CLONCE, BREWER, EDENS, TALLEY

ABSENT: JESSEE

APPROVED BY ROLL CALL

YES 20 NO 0 ABSTAIN 0 ABSENT 1

### 2019/02/07 BUDGET AMENDMENT – SOLID WASTE FUND \*MOTION BY JOHN METZ, SECOND BY CHARLES THACKER

YES:

HERRELL, BRIDWELL, TRENT, BARRETT, GIBSON, KERN, ALVIS,

HOUSEWRIGHT, THACKER, FIELDS, GOINS, SPEAKS, DAVIS, DEWITTE,

METZ, BARKER, CLONCE, BREWER, EDENS, TALLEY

ABSENT: JESSEE

APPROVED BY ROLL CALL

YES 20 NO 0 ABSTAIN 0 ABSENT 1

### 2019/02/08 GENERAL PURPOSE SCHOOL FUND BUDGET AMENDMENT \*MOTION BY JOHN METZ, SECOND BY DONNIE TALLEY

YES: HERRELL, BRIDWELL, TRENT, BARRETT, GIBSON, KERN, ALVIS,

HOUSEWRIGHT, THACKER, FIELDS, GOINS, SPEAKS, DAVIS, DEWITTE,

METZ, BARKER, CLONCE, BREWER, EDENS, TALLEY

ABSENT: JESSEE

APPROVED BY ROLL CALL

YES 20 NO 0 ABSTAIN 0 ABSENT 1

### 2019/02/09 FEDERAL PROJECTS FUND BUDGET AMENDMENT \*MOTION BY JOHN METZ, SECOND BY NANCY BARKER

YES: HERRELL, BRIDWELL, TRENT, BARRETT, GIBSON, KERN, ALVIS,

HOUSEWRIGHT, THACKER, FIELDS, GOINS, SPEAKS, DAVIS, DEWITTE,

METZ, BARKER, CLONCE, BREWER, EDENS, TALLEY

ABSENT: JESSEE

APPROVED BY ROLL CALL

YES 20 NO 0 ABSTAIN 0 ABSENT 1

### 2019/02/10 APPROVAL OF NOTARIES PUBLIC \*MOTION BY DAWSON FIELDS, SECOND BY CHARLES THACKER

YES: HERRELL, BRIDWELL, TRENT, BARRETT, GIBSON, KERN, ALVIS,

HOUSEWRIGHT, THACKER, FIELDS, GOINS, SPEAKS, DAVIS, DEWITTE,

METZ, BARKER, CLONCE, BREWER, EDENS, TALLEY

ABSENT: JESSEE

APPROVED BY ROLL CALL

YES 20 NO 0 ABSTAIN 0 ABSENT 1

### MOTION TO SUSPEND THE RULES FOR OUT OF ORDER 2019-02-01 \*MOTION BY DAWSON FIELDS. SECOND BY GLENDA DAVIS

YES: HERRELL, BRIDWELL, TRENT, BARRETT, GIBSON, KERN, ALVIS, HOUSEWRIGHT,

THACKER, FIELDS, GOINS, SPEAKS, DAVIS, DEWITTE, METZ, BARKER, CLONCE, BREWER, EDENS, TALLEY

ABSENT: JESSEE

APPROVED BY ROLL CALL YES 20 NO 0 ABSTAIN 0 ABSENT 1

# OUT OF ORDER RESOLUTION 2019-02-01 – A RESOLUTION OF THE HAWKINS COUNTY LEGISLATIVE BODY TO AUTHORIZE THE COUNTY MAYOR TO MAKE AND SIGN AN APPLICATION FOR COMMUNITY BLOCK GRANT FUNDS (CDBG) FOR FIRST UTILITY DISTRICT FOR WATER LINE EXTENSION PROJECT

\*MOTION BY CHARLIE THACKER, SECOND BY RICK BREWER

### MOTION TO AMEND OUT OF ORDER RESOLUTION 2019-02-01 – TO INCLUDE MOUNT ZION ROAD MOTION BY DANNY ALVIS, SECOND BY MARK DEWITTE

YES: HERRELL, BRIDWELL, TRENT, BARRETT, GIBSON, KERN, ALVIS, HOUSEWRIGHT, THACKER, FIELDS, GOINS, SPEAKS, DAVIS, DEWITTE,

METZ, BARKER, CLONCE, BREWER, EDENS, TALLEY

ABSENT: JESSEE

APPROVED BY ROLL CALL YES 20 NO 0

YES 20 NO 0 ABSTAIN 0 ABSENT 1

#### OUT OF ORDER RESOLUTION 2019/02/01 – AS AMENDED

YES:

HERRELL, BRIDWELL, TRENT, BARRETT, GIBSON, KERN, ALVIS,

HOUSEWRIGHT, THACKER, FIELDS, GOINS, SPEAKS, DAVIS, DEWITTE,

METZ, BARKER, CLONCE, BREWER, EDENS, TALLEY

ABSENT:

**JESSEE** 

APPROVED BY ROLL CALL

YES 20 NO 0 ABSTAIN 0 ABSENT 1

MOTION TO ADJOURN

\*MOTION BY DAWSON FIELDS, SECOND BY HANNAH SPEAKS

VOTE FOR APPOVAL OF MINUTES OF JANUARY 2019 COMMISSION MEETING

YES

NO

ABSTAIN

**ABSENT**